



## **NOAA JPSS Monthly Program Office**

# AMP/STAR FY23 TTA

Lihang Zhou, DPMS Deputy Xingpin Liu, Algorithm Sustainment Lead Ingrid Guch, Acting JPSS STAR Program Manager Alisa Young, AMP Deputy for Science & JPSS STAR Program Manager (on Detail)

Dec, 2022



## NOAA-21 Post-Launch Monitored by ICVS

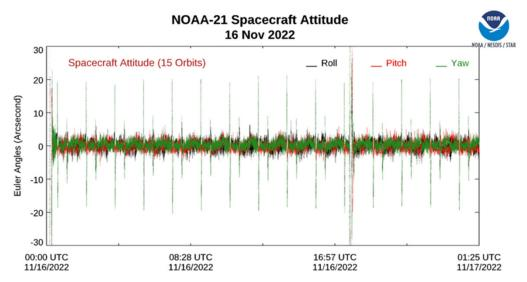


Figure. NOAA-21 satellite attitude monitoring in roll, pitch, and yaw directions on November 16<sup>th</sup>, 2022. The unusually large deviations in these values are due to pre-planned postlaunch spacecraft maneuvers.

JPSS-2 was successfully launched on November 10 and officially renamed to NOAA-21 on November 16. ICVS has been updated to provide a near real time monitoring of NOAA-21 satellite spacecraft on-orbit health status and attitude monitoring service for the JPSS mission. This information may greatly help STAR JPSS instrument Cal/Val teams, the flight team and other NOAA-21 mission teams learn the satellite attitude and aboard instrument pre-activation status. Some instrument dependent temperatures, obtained from Spacecraft Telemetry RDR datasets, are also supplied in the ICVS NOAA-21 LTM password protected web site (https://www.star.nesdis.noaa.gov/icvs-beta/) to demonstrate the pre-activation status of aboard instruments including ATMS, CrIS, VIIRS, and OMPS.



## NOAA-21 ATMS First Light Imagery

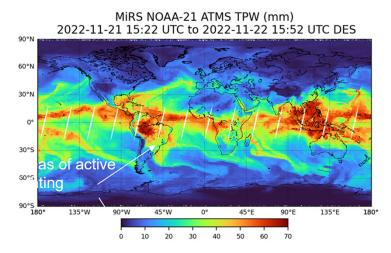
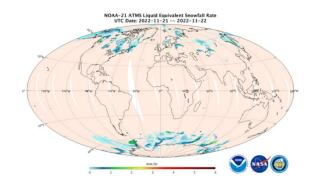


Figure. First light imagery of MIRS TPW from November 21-22, 2022.



On November 23, 2022 - 12 days after launch - the first light imagery from NOAA-21's ATMS and several derived products was released. These images, created at STAR, are the first glimpses at the high quality data from ATMS that will be used to improve numerical weather prediction among other uses. In addition to imagery of Channel 18 radiances, STAR scientists also produced first light imagery of the MIRS Total Precipitable Water and the MIRS Snowfall Rate - both of which are created using data from ATMS. In the next few weeks, STAR scientists will produce first light imagery from the VIIRS, CrIS, and OMPS as those instruments come on line

Figure. First light imagery of the ATMS derived Snowfall Rate from November 21-22, 2022.



## NOAA-21 ATMS declared Beta

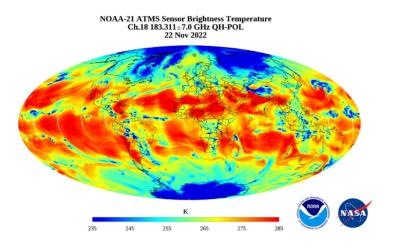


Figure. ATMS Channel 18 brightness temperature for November 22.


The ATMS team has worked intensively for post-launch instrument performance optimization and ATMS science data preand post-launch calibration and validation. The preliminary assessment of ATMS science data proves:

- On-orbit NEAT is consistent with pre-launch analysis results and meets specification with margins;
- Channel striping noise and correlation have been assessed and are improved compared to those of previous builds;
- NOAA-21 and NOAA-20 TDR-to-TDR nadir comparisons show agreement between 0 to 0.5 K across all channels (N-21 has a slight warm bias).
- NOAA-21 has similar TDR bias as NOAA-20 when comparing against ECMWF/CRTM
- NOAA-21 MiRS is comparable with NOAA-20 MiRS

Based on the assessment results, NOAA-21 ATMS science data quality has met the Beta Maturity requirements. It has been declared that NOAA-21 ATMS TDR and SDR beta maturity effective from 20:05:01 UTC on November 22.



Mauna Loa Eruption Viewed from JPSS Satellites



On November 27, Hawaii's largest volcano – Mauna Loa – began erupting. These eruptions, though not significantly explosive, have none the less released a significant amount of lava onto the slopes of the island and SO2 into the atmosphere. Both are able to be monitored from the JPSS satellites. The figure, taken from JSTAR Mapper, shows the a plume of Sulfur Dioxide being lofted over the eastern Pacific. The purple spot on the island of Hawaii is the lava flow, as seen through the Fire Radiative Power product. In this case, the hot spot is displayed in purple because it is flagged as a persistent anomaly (volcano) rather than a wild fire.



# Accomplishments

Delivery Date	Delivery Algorithm Packages (DAPs) – Enterprise Products:	Recipient
11/01/2022	Offline LSA VIIRS albedo climatology LUT replacement	NDE
11/01/2022	Patch to SuperDAP to adjust valid ranges of variables	NDE
11/15/2022	NVPS VI Preliminary CCAP Delivery for SCR by OSPO	NCCF
11/15/2022	NVPS GVF Preliminary CCAP to OSPO for SCR	NCCF
11/15/2022	JPSS Cloud Base Height/Cloud Cover Layers Patch CCAP Delivery	NCCF
11/16/2022	IMS/SSMI Snow Mask Prelim CCAP to OSPO for SCR	NCCF
11/16/2022	JPSS Fractional Snow Cover Final CCAP	NCCF
11/16/2022	JPSS Ice Age/Concentration Final CCAP	NCCF
11/18/2022	JPSS Volcanic Ash Final CCAP Delivery. No scientific changes since the VIIRS "Super DAP" v3r2 delivery to NDE	NCCF
11/23/2022	MiRS v11.8 Final CCAP Patch to address GFS issues	NCCF



# Accomplishments – JPSS Cal Val Support

## • NOAA-20/S-NPP Operational Calibration Support:

S-NPP	Weekly OMPS TC/NP Dark Table Updates	11/08/22, 11/15/22, 11/22/22, 11/28/22, 12/06/22
NOAA-20	Weekly OMPS TC/NP Dark Table Updates	11/08/22, 11/15/22, 11/22/22, 11/28/22, 12/06/22
S-NPP	Bi-Weekly OMPS NP Wavelength & Solar Flux Update	11/08/22, 11/22/22, 12/06/22
NOAA-20	Bi-Weekly OMPS NP Wavelength & Solar Flux Update	11/15/22, 11/29/22
S-NPP	Monthly VIIRS LUT Update of DNB Offsets and Gains	11/28/22
NOAA-20	Monthly VIIRS LUT Update of DNB Offsets and Gains	11/28/22



- December, 2022 Maturity Review:
  - ATMS TDR/SDR (Provisional Maturity)
- January, 2023 Maturity Review:
  - VIIRS SDR (Beta Maturity, TBC)
  - VIIRS KPP Imagery EDRs (Beta Maturity, TBC)
  - CrIS SDR (Beta Maturity)
  - OMPS SDR (OMPS-NP & OMPS-TC, Beta Maturity)

## • February, 2023 Maturity Review:

- VIIRS SDR ((Provisional Maturity)
- CrIS SDR ((Provisional Maturity)
- OMPS SDR (OMPS-NP & OMPS-TC, (Provisional Maturity)
- VIIRS KPP Imagery EDRs ((Provisional Maturity)
- VIIRS non-KPP Imagery EDRs (Beta Maturity)
- OMPS Ozone EDR (V8Pro & V8TOz, Beta Maturity)



## **Upcoming Milestones/Deliveries**

• JSTAR Code/LUT/Product Deliveries:

DAP to DPMS:

- Jan-23: ATMS J2 PCT updates (as needed)
- Jan-23: CrIS J2 Eng Pkg update delivery
- Jan-23: VIIRS J2 LUTs update delivery
- Jan-23: OMPS J2 LUTs update delivery

NOAA-20/JPSS-2 Algorithm DAP to NCCF: (only two remaining for J2-Ready)

- Nov-22: J2-ready OMPS LP DAP to ASSISTT (Science team yet to deliver, December)
- Mar-23: J2-ready OMPS LP DAP to NCCF (ASSISTT → NCCF)
- Mar-23: J2-ready Ocean Color DAP to NCCF (ASSISTT → NCCF)



Milestones	Original Date (column l)	Forecast Date	Actual Completion Date	Variance Explanation
Algorithm Updates DAPs/CCAPs				
ATMS J2 PCT updates (as needed)	Jan-23	Jan-23		
CrIS J2 Eng Pkg update delivery	Jan-23	Jan-23		
VIIRS J2 LUTs update delivery	Jan-23	Jan-23		
OMPS J2 LUTs update delivery	Jan-23	Jan-23		
OMPS LP J2 ready DAP (to NCCF)	Mar-23	Mar-23		
Ocean Color J2 ready DAP (to NCCF)	Mar-23	Mar-23		
CCAP to NCCF (Aerosol AOD & ADP)	Oct-22	Oct-22	10/26/22	
CCAP to NCCF (CM,Phase, Height, CBH, CCL, COMP)	Oct-22	Oct-22	10/26/22	
CCAP to NCCF (VPW, Cryosphere, Volcanic Ash)	Nov-22	Nov-22	VPW not Delivered 11/15/2022, 11/18/2022	
CCAP to NCCF (LST, LSA)	Nov-22	Nov-22	Delayed to 12/15/2022	
CCAP to NCCF (VI, GVF)	Nov-22	Nov-22	11/15/2022	
CCAP to NCCF (MiRS, OMPS NP V8Pro)	Jan-23	Jan-23	MiRS:12/31; OMPS 01/31	
CCAP to NCCF (HEAP, N4RT)	Mar-23	Mar-23		
CCAP to NCCF (ACSPO SST)	Apr-23	Apr-23		
Enterprise Fires	Apr-23	Apr-23		
CCAP to NCCF (VH, VOLCAT Phase 1, OMPS V8TOz)	May-23	May-23		
CCAP to NCCF (Gridded Land)	Jul-23	Jul-23		
CCAP to NCCF (Cloud Provisional) NOAA JPSS Program Office	Jul-23 Monthly • OFFICIAL	Jul-23 USE ONLY		



Milestones	Original Date	Forecast Date	Actual Date	Variance Explanation
Algorithm Cal/Val/LTM				
JPSS-2 First Light Images (Nov-22: ATMS; Dec-22: CrIS, VIIRS, OMPS)	Dec-22	Dec-22	11/22/2022 ATMS	
FY22 End of Year Science Team Presentations (all teams)	Nov-22	Nov-22	Not Needed	
FY24 Program Management Review (all teams)	Jun-23	Jun-23		
AST-2022 (VIIRS Annual Surface Type)	Sep-23	Sep-23		
Transfer reprocessed S-NPP SDR data to CLASS (finish by Oct-2023); Start EDR reprocessing for some products	Sep-23	Sep-23		
JPSS-3 pre-launch test data review/analyze (SDR teams); JPSS-3/JPSS-4 activities/reviews support	Sep-23	Sep-23		
Maintain / Update ICVS (develop ICVS JPSS-2 modules to support varies activities: monitoring, inter-sensor comparison, …)	Sep-23	Sep-23		
Maintain / Expand (to include JPSS-2 products) JSTAR Mappers	Sep-23	Sep-23		
Images of the Month	Monthly	Monthly		



Milestones	Original Date	Forecast Date	Actual Date	Variance Explanation
NOAA-21 Cal/Val Maturity Reviews				
ATMS TDR/SDR (B/P: Dec-2022; V: May-2023)	May-23	May-23	Beta Achieved 11/30	
CrIS SDR (B: Jan-23; P: Feb-23; V: Aug-23)	Aug-23	Aug-23		
VIIRS SDR (B: Dec-22; P: Feb-23; V: May-23)	May-23	May-23		
OMPS SDR (B: Jan-23; P: Feb-23; V: Aug-23)	Aug-23	Aug-23		
KPP VIIRS Imagery (B: Jan-23; P: Feb-23; V: May-23)	May-23	May-23		
Non-KPP VIIRS Imagery (B: Feb-23; P: Mar-23; V: Jul-23)	Jul-23	Jul-23		
Clouds (B: CM: Apr-23; Others: Jul-23; P: Aug-23)	Aug-23	Aug-23		
Aerosol AOD (B: Apr-23; P: Sep-23)	Sep-23	Sep-23		
Aerosol ADP (B: Mar-23; P: Aug-23)	Aug-23	Aug-23		
Volcanic Ash (B: Jul-23; P: Aug-23)	Aug-23	Aug-23		
Cryosphere (B: May-23; P: Aug-23 for Sea Ice & Binary Snow)	Aug-23	Aug-23		
Active Fires (B: May-23; P: Aug-23)	Aug-23	Aug-23		
LST/LSA/SR/GVF/VI (B: May-23)	May-23	May-23		
Vegetation Health (B: Jul-23)	Jul-23	Jul-23		
Ocean Color (B: Sep-23)	Sep-23	Sep-23		
SST (B: Mar-23; P: Jun-23)	Jun-23	Jun-23		
VPW (B: Sep-23)	Sep-23	Sep-23		
VFM (B: May-23)	May-23	May-23		
NUCAPS (B: May-23)	May-23	May-23		
MiRS (B: Mar-23; P: Aug-23)	Aug-23	Aug-23		
SFR (B: May-23)	May-23	May-23		
OMPS NP EDR V8Pro & V8TOz (B: Feb-23; P: Mar-23)	Mar-23	Mar-23		
OMPS LP (B: Mar-23)	Mar-23	Mar-23		



Milestones	Original Date	Forecast Date	Actual Completion Date		
Operational/Program Support					
S-NPP: Weekly OMPS TC/NP Dark Table Updates	Weekly	Weekly	10/04/22, 10/12/22, 10/19/22, 10/26/22, 11/01/22, 11/08/22, 11/15/22, 11/22/22, 11/28/22, 12/06/22		
S-NPP: Bi-Weekly OMPS NP Wavelength & Solar Flux	Bi-Weekly	Bi-Weekly	10/12/22, 10/26/22, 11/08/22, 11/22/22, 12/06/22		
S-NPP: Monthly VIIRS LUT update of DNB Offsets and Gains	Monthly	Monthly	<b>10/04/22, 11/01/22,</b> 11/28/22		
NOAA-20: Weekly OMPS TC/NP Dark Table Updates	IP Dark Table Weekly Weekly Weekly Weekly				
NOAA-20: Bi-Weekly OMPS NP Wavelength & Solar Flux	Bi-Weekly	Bi-Weekly	10/04/22, 10/19/22, 11/02/22, 11/15/22, 11/29/22		
NOAA-20: Monthly VIIRS LUT update of DNB Offsets and Gains	Monthly	Monthly	<b>10/04/22, 11/01/22,</b> 11/28/22		
NOAA-21: Weekly OMPS TC/NP Dark Table Updates	Weekly	Weekly	No update expected until January		
NOAA-21: Bi-Weekly OMPS NP Wavelength & Solar Flux	Bi-Weekly	Bi-Weekly	No update expected until January		
NOAA-21: Monthly VIIRS LUT update of DNB Offsets and Gains	Monthly	Monthly	No update expected until January		
Mx builds deploy regression review/checkout (Mar-23 Mx8; Jun-23 Mx9; Sep-23 Mx10; SDRs and VIIRS Imagery teams)	Sep-22	Sep-22	NOAA-20 MX8 SOL STAR 'Go/No GO' Report Due: Mid-February NOAA-20 MX8 I &T STAR 'Go/NOGO' Report Due: Mid-March		

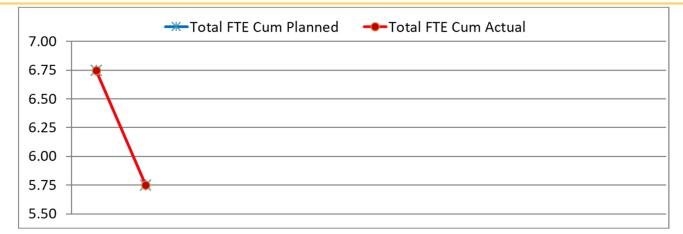
# **STAR JPSS Schedule: TTA Milestones**

Task	2	202	1						2022	2					2023										
		11	12	1	2	3	4	5	6 7	8	9	10	11 12	1	2	3	4	5	6	7	8	9	10	11	12
ATMS SDR/TDR					Δ		1			•		1		•	1			0		Þ				►	
CrIS SDR														🗖 🗖 🔿			1			Þ			1		
/IIRS SDR	•	>			~		• •			٠	$\Delta\!\Delta$			🖬 👐						⊳				Þ	
DMPS SDR		•	٠	•						•				📫 🗆 👀			1			Þ			1	Þ	
magery EDR			1				1							•							•	- <b>-</b>		Þ	
Sea Surface Temperature	<b>ہ</b>			1			•							1	•		•							Þ	
Dcean Color	•	>		<	>									•									0	Þ	•
MPS Ozone (TC: V8TOz)		<	>		۰	-	1	₽			1	1		•			1	1	-		1			Þ	
OMPS Ozone (NP: V8Pro)					٠		1	Þ	4			1		•			1		1						
OMPS LP (SDR & EDR)							•				٥				1		1		1	DØ		۰			d i
Aerosol Optical Depth (AOD)			٠	1						٠				1	1			۰		DO				Þ	
Aerosol Detection (ADP)			٠		1					٠		1			1		٠	1	٠			1	1		
/olcanic Ash (VolAsh)			٠							٥					1		•		•					Þ	
loud Mask			٠	1						٠			Þ	1			0		•	Þ				Þ	
Cloud Properties			٠	1						٠				1			۰		•				1	Þ	
ce Surface Temperature	Þ		٠	1						٠				1			۰		•						1
Sea Ice (Age/Concentration)	Þ		٠							۰				1			۰		•						
Snow Cover	Þ		٠	1					D	•				1		1	•		•	DØ		۰			
Active Fires		►				٠											٠		•					Þ	
Surface Reflectance	I			1	<b></b>		1							1	1	1	1		1	Þ		٠			
Surface Albedo		>	•	4	1		٥			•		1			1		1			DØ		۰	1		
and Surface Temperature	0	>	•	\$			•			۰					1		1					۰			
egetation Indices	Þ				1	<	>>								1	1	1	1			٠		۰		
Green Vegetation Fraction	Þ				1	<	>>					1			1		1			00	1	۰			-
egetation Health			۰		1												1		1				۰		•
Annual Surface Type	Þ				1		1	>			•	1					1						۰	►	1
IUCAPS		►					٠													DØ		٠			
liRS	••	•	1	¢		•	$\diamond \diamond$										•		•					Þ	6
now Fall Rate (SFR)						•	• •								1		٠		•						-
IIRS Polar Winds (VPW)			٠				1			•										DØ.		•			0
IIRS Flood Mapping (VFM)							-				▼						-			DO		٠	1		
GCOM	-	_			7			Þ			•	۵	Þ		٥		-			Þ					

• Chart not updated for status as of end November 2022 ~ awaiting Quality Assurance (QA) Analyst replacement.



# J-STAR FY23 Planned v Actual Staffing Plan



J-STAR FTEs	Oct '22	Nov '22	Dec '22	Jan '23	Feb '23	Mar '23	Apr '23	May '23	Jun '23	Jul '23	Aug '23	Sep '23
Cum Planned (CS)	1.00	1.00	1.00	1.00	1.00	1.00	1.00	1.00	1.00	1.00	1.00	1.00
Cum Actual (CS)	1.00	1.00										
Cum Planned (WYE)	5.75	4.75										
Cum Actual (WYE)	5.75	4.75										
Total FTE Cum Planned	6.75	5.75										
Total FTE Cum Actual	6.75	5.75										

CS: Alisa Young (on detail) WYE: Qingyuan Richard Zhang (Corp) Prasanjit Dash (SOCD) Michael Cheeseman (SMCD) Murty Divakarla (25%) Tom Atkins (50%) Tess Valenzuela (RMD) awaiting Quality Assurance Analyst



# Color code: Green: Completed Milestones Gray: Ongoing FY23 Milestones



# ATMS SDR

#### Accomplishments / Events:

- Attended JPSS-2 User Science Workshop to present ATMS readiness status.
- Worked closely with MIT/LL. NASA, and NGAZ ATMS teams to work on NOAA-21 ATMS post-launch test (PLT) data sets for data quality evaluation.
- Produced the NOAA-21 ATMS first light image for NESDIS news room announcement.
- Prepared the NOAA-21 ATMS data beta maturity review package, including ATMS early orbit checkout (EOC) instrument health status/performance, science data quality, and related documentations. ٠
- Presented the NOAA-21 ATMS beta maturity status report in the review meeting. The beta maturity status was approved by JPSS program based on the package provided by ATMS SDR team. ٠
- Implemented the NOAA-21 ATMS BUFR data generation package and converted the ATMS TDR/SDR/GEO from HDF5 format to BUFR format and delivered the data to NWP users for further ٠ impact study.
- Held ATMS SDR team daily meeting to discuss and report the NOAA-21 ATMS data analysis results.
   Communicated with NASA team for the latest PLT schedule.
- Initiated NOAA-21 ATMS Processing Coefficients Table (PCT) update to temporarily fix the instrument health status quality flag issues.

Milestones	Original Date	Forecast Date	Actual Completion Date	Variance Explanation
NOAA-21 ATMS TDR/SDR First light and Beta Maturity	Nov-23	Nov-23	11/30/22	
NOAA-21 ATMS TDR/SDR Provisional Maturity	Dec-23	Dec-23	12/15/22	
NOAA-21 ATMS TDR/SDR Validated Maturity	May-23	May-23		
Evaluate new NEDT algorithm performance	Sep-23	Sep-23		
LTM and Anomaly Resolution (S-NPP, NOAA-20, NOAA-21)	Aug-23	Aug-23		

## **Overall Status:**

	Green <sup>1</sup> (Completed)	Blue <sup>2</sup> (On-Schedule)	Yellow <sup>3</sup> (Caution)	Red <sup>4</sup> (Critical)	Reason for Deviation
Cost / Budget		х			
Technical / Programmatic		х			
Schedule		х			

Project has completed. 1.

2. Project is within budget, scope and on schedule.

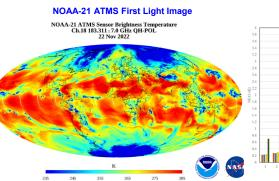
З. Project has deviated slightly from the plan but should recover.

Project has fallen significantly behind schedule, and/or significantly over budget. 4.

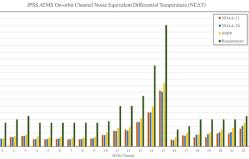
#### Issues/Risks:

None

### Highlights:



#### NOAA-21 ATMS on-orbit NEdT comparison with S-NPP and NOAA-20



November 2022



# **CrIS SDR**

#### Accomplishments / Events:

- Since the Launch of JPSS-2 CrIS on November 10, began monitoring the status of the activation of the CrIS instrument, and reported on updates and events (Fig. 1). Made further developments to the JPSS-2 CrIS Path to Provisional Plan.
- With the power-on of the JPSS-2 CrIS instrument, Science telemetry data has begun being collected (Fig. 2). Most of
  the telemetry values of out of range because the instrument is still in safe mode and at a high temperature, but the
  current values are as expected.
- Finalizing preparations for the CrIS Assessment tools for JPSS-2 CrIS, including preparing a plot format for the first Light, The noise trending for all channels, the instrument responsivity, updates to the JPSS-2 Coefficients for the CRTM.
- Making progress on the preparation of several journal articles, including one on JPSS-2 CrIS, one on the JPSS-2 Neon Mitigation plan, and one on the JPSS CrIS Spike Anomaly Algorithm.
- Developing an Intercomparison between the JPSS CrIS SDR data and the COSMIC-2 wetPrf data. Began with the collocation of NOAA-20 CrIS's stratospheric channels and COSMIC-2 with the criteria of spatial distance less than 50 km, and temporal difference less than 1.5 hours over ocean (Fig. 3)
- · Working to extend the new STAR CrIS SDR Cal/Val website to the JPSS-2 CrIS instrument
- Delivered an NEdT plot for NOAA-20 CrIS to the NPROVs group (Fig. 4)
- Performed an assessment of the Tonga volcano eruption (with a focus on channels sensitive to SO2 variation) using CrIS PC reconstructed radiances (Fig. 5). The dynamic range increases are consistent with the BT differences represented in the operational SDR product for the same day.

Milestones	Original Date	Forecast Date	Actual Completion Date	Variance Explanation
Participate in commissioning of NOAA-21 CrIS, requiring at least 6 months of intensive calibration and validation activities.	Sep-23	Sep-23		
Transition the J2 CrIS SDR data product to the Beta Maturity Level by Launch+57 days	Jan-23	Jan-23		
Transition the J2 CrIS SDR data product to the Provisional Maturity Level by Launch+82	Feb-23	Feb-23		
Transition the J2 CrIS SDR data product Validated Maturity Level by Launch+8 months	Aug-23	Aug-23		
Maintain 3 CrIS sensors (SNPP, NOAA-20 and NOAA-21) in orbit providing Key Performance Parameter (KPP) products.	Sep-23	Sep-23		

## **Overall Status:**

	Green <sup>1</sup> (Completed)	Blue <sup>2</sup> (On-Schedule)	Yellow <sup>3</sup> (Caution)	Red <sup>4</sup> (Critical)	Reason for Deviation
Cost / Budget		х			
Technical / Programmatic			х		See Issues/Risks
Schedule			х		See Issues/Risks

1. Project has completed

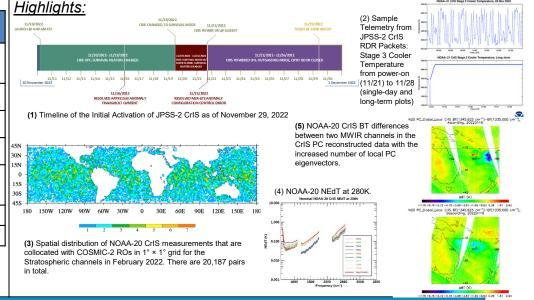
2. Project is within budget, scope and on schedule.

3. Project has deviated slightly from the plan but should recover.

4. Project has fallen significantly behind schedule, and/or significantly over budget.

#### lssues/Risks:

- The CrIS Team got a 100TB storage on STAR servers (data638 and data645) in May 2022. However, the CrIS Team is still in need of hardware/software resources. Presently, there is only one server dedicated to 6 CrIS Team members. We have received access to new servers, but these are shared with other STAR teams, and additional dedicated servers is still desirable. There is a risk for the CrIS SDR Team to continue on such a single server environment for the operational CrIS Cal/Val activities that include 5 CrIS sensors (SNPP, JPSS-1 to -4). This may affect the timely completion of deliverables and program milestones. The recommendation is to have one additional adestructrises as server/storage as soon as possible (< 2 months) and add another server/storage in the next months. A new MATLAB license is also required. Corresponding hardware/software quotations and SNO have been submitted.</p>



NOAA JPSS Program Office Monthly • OFFICIAL USE ONLY

November 2022

18



# **VIIRS SDR**

#### Accomplishments / Events:

- Updated the JPSS-2 VIIRS SDR Cal/Val timeline for the launch date of 11/10/2022
- Monitored the JPSS-2 (now NOAA-21) spacecraft attitude and ephemeris data since the successful launch and verified that the local time of the northbound equator crossings for the satellite is well within the requirements of VIIRS radiometric calibration
- Monitored NOAA-21 VIIRS activation on 11/20/2022 and confirmed that the first SDR granules were successfully processed by IDPS, including the OBC IP files: assisted in adjusting timing of the SDSM measurements; monitored VIIRS telemetry and temperature data
- Analyzed results from several JPSS-2/NOAA-21 VIIRS Post-Launch Tests in collaboration between NOAA STAR and NASA VCST Cal/Val teams
- Assisted in scheduling and analyzed data from N20 and NPP VIIRS lunar calibration with spacecraft
  roll maneuvers on 11/4/2022: shown that radiometric calibration LUT update is not needed yet
- Created and delivered for deployment in the IDPS operations updated N20 and NPP DNB offset (DN0) and gain-ratios LUTs generated using the new moon calibration data from 11/23/2022

Milestones	Original Date	Forecast Date	Actual Completion Date	Variance Explanation
Post-launch Cal/Val for J2 (from First light to VIIRS SDR Beta Maturity	Dec-22	Dec-22		
VIIRS SDR Provisional Maturity	Feb-23	Feb-23		
VIIRS SDR Validated Maturity	May-23	May-23		
Monthly lunar calibration (predictions and analyses)	Jul-23	Jul-23		
Monthly delivery of VIIRS DNB calibration LUTs	Sep-23	Sep-23		
Geolocation monitoring using CPM (for NPP, N20 and N21)	Sep-23	Sep-23		
J2 on-orbit calibration LUT development	Sep-23	Sep-23		

## **Overall Status:**

	Green <sup>1</sup> (Completed)	Blue <sup>2</sup> (On-Schedule)	Yellow <sup>3</sup> (Caution)	Red <sup>4</sup> (Critical)	Reason for Deviation
Cost / Budget		х			
Technical / Programmatic		х			
Schedule		х			

1. Project has completed.

2. Project is within budget, scope and on schedule.

3. Project has deviated slightly from the plan but should recover.

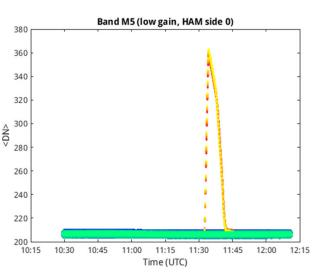
4. Project has fallen significantly behind schedule, and/or significantly over budget.

#### Issues/Risks:

None

### Highlights:

NOAA-21 VIIRS onboard calibrator measurements extracted from OBC IP files produced by IDPS for one orbit on 11/24/2022: the red/yellow dots show solar diffuser data required for radiometric calibration of the reflective bands; the blue/green dots and circles (overlapping) show data from space view and onboard blackbody, respectively, needed to determine dark offsets



November 2022



# **OMPS SDR**

#### Accomplishments / Events:

- Derived and delivered OMPS biweekly NP solar irradiance bi-weekly LUTs.
- Delivered the OMPS NM/NP weekly dark backup LUTs using the NOAA package for test of the ASSISTT. The capability to generate weekly SNPP/NOAA-20 OMPS NM/NP dark LUTs using the NOAA code is entirely built. The replacement to the NASA delivery is in a plan.
- Continued to routinely monitor SNPP OMPS dark calibration recovery status. No anomaly was captured.
  - Support to the J2 OMPS functional test and early-orbit data analysis, including but not limited to the following activities. Examined the preliminary OMPS NM/NP telemetry RDR data from JPSS-02. It is captured that for the NOAA-21
    - OMPS NP, it is about 5°C warmer than the NOAA-20 OMPS NP CCD temperature. - Analyzed the JPSS OMPS LED data to determine if any wavelength dependence exists within the LED data itself
    - (see figures). - Developed tools to track JPSS-02 OMPS NM/NP/LP RDR/SDR diagnostic measurement activities (e.g. LED, dark
    - Developed tools to track JPSS-02 OMPS NM/NP/LP RDR/SDR diagnostic measurement activities (e.g., LED, dark and door-closed EV radiance measurements).
    - Monitored the JPSS-02 OMPS NM/NP instrument performance in coordination with the ICVS team.
- Continued work on the implementation of ADR10039 in an offline ADL in support to the J2 OMPS SDR calibration/validation.
   Especially, modified the JPSS-02 NM sample and macro out LUTs to ensure the right end cross track macro pixels are binned with 4 CCD pixels. ADL was then run for the May 18, 2022 JCT3 TVAC full day data.
- Work is ongoing to run the OMPS SDR V-CRTM packages to produce time series analyses of O-B and double difference (DD) for OMPS NM SDR products (AMS presentation preparation).
- Continued analyzing the impact of adding a polarization component into the OMPS SDR VCRTM package.
- Chunhui Pan has resigned from the JPSS OMPS project, while a replacement is well set up to mitigate this impact,

Milestones	Original Date	Forecast Date	Actual Completion Date	Variance Explanation
NOAA-21 First Light OMPS NM, NP SDR First Light and Beta Maturity	Jan-23	Jan-23		
OMPS NM, NP SDR Provisional Maturity	Feb-23	Feb-23		
OMPS NM, NP SDR Validated Maturity	Aug-23	Aug-23		
Delivery of weekly dark LUTs for NM and NP	Sep-23	Sep-23		
Delivery of wavelength and solar flux LUTs for NM and NP	Sep-23	Sep-23		

## **Overall Status:**

	Green <sup>1</sup> (Completed)	Blue <sup>2</sup> (On-Schedule)	Yellow <sup>3</sup> (Caution)	Red <sup>4</sup> (Critical)	Reason for Deviation
Cost / Budget		х			
Technical / Programmatic		х			
Schedule			x		

1. Project has completed.

2. Project is within budget, scope and on schedule.

3. Project has deviated slightly from the plan but should recover.

4. Project has fallen significantly behind schedule, and/or significantly over budget.

#### Issues/Risks:

None

#### Wavelength dependency Analysis of JPSS-02 OMPS NP LED Raw Counts

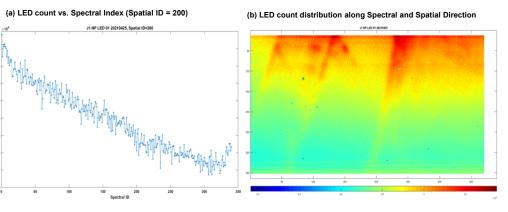


Figure: The left image (a) shows the NOAA-20 NP LED 01 Raw Counts from spatial ID 200 as a function of spectral ID. The right image (b) shows the full NOAA-20 NP LED 01 data at all spatial and spectral channels. Both sets of data are taken from April 25, 2021. A wavelength dependence can be seen in both images, where Raw Count values gradually decrease across spectral channels.



# **SDR Reprocessing**

November 2022

## Accomplishments / Events:

- The official transition of the reprocessed SNPP SDRs to CLASS/NCEI started on December 1, 2021.
- The transition of the reprocessed SNPP ATMS (V1 and V2), CrIS, and OMPS (V1 and V2) data was completed in December 2021, February 2022 and March 9, 2022, respectively. These data are available at CLASS website now.
- The transition of the reprocessed SNPP VIIRS started on March 15, 2022.
- The VIIRS data transition is ongoing with 6 parallel jobs with data volume control of a stable daily data transition speed of ~2.97 T/day
- The reprocessed SNPP VIIRS SDR data from 1/2/2012 to 1/1/201 (765.41T, 47.39% of total) has been completed as of November 30, 2022.
- During September to October 2022, we completed transition of 179.59T VIIRS data
- It's expected that the VIIRS data transition will complete in October 2023.

					Sensor	Data Type (nai
						TDR (TATMS
Milestones	Original	Forecast	Actual Completion	Variance	ATMS	SDR (SATMS
	Date	Date	Date	Explanation		GEO (GATMO
Complete transition of reprocessed SNPP VIIRS SDR	00/0000	10/0000		1		TDR (TATMS
to CLASS	03/2022	10/2023		1 month	ATMS	SDR (SATMS
Second millstone TBD; will be provided in Jan. 2023						GEO (GATMO
report						GCRSO
					CrIS	SCRIS
						SCRIF
					0.100	TC (SOMTC, GO
					OMPS	NP (SOMPS, GO
						NP (SOMPS, GO
					OMPS	TC (SOMTC, GO
					VIIRS	VIIRS ALL SE
	1	ļ		1	Total	

## <u>Overall Status:</u>

	Green <sup>1</sup> (Completed)	Blue <sup>2</sup> (On-Schedule)	Yellow <sup>3</sup> (Caution)	Red <sup>4</sup> (Critical)	Reason for Deviation
Cost / Budget		х			
Technical / Programmatic		х			
Schedule		х			

1. Project has completed.

2. Project is within budget, scope and on schedule.

3. Project has deviated slightly from the plan but should recover.

4. Project has fallen significantly behind schedule, and/or significantly over budget.

#### Issues/Risks:

#### None

Highlights Status of the Reprocessed SNPP Data Transition							
Sensor	Data Type (name)	Period	Notes	Volume (Tb)	Status		
	TDR (TATMS)	2011-11-08 to 2019-10-15	V2	0.406	Completed on Dec.		
ATMS	SDR (SATMS)	2011-11-08 to 2019-10-15	V2	0.431			
	GEO (GATMO)	2011-11-08 to 2019-10-15	V2	0.420	20, 2021		
	TDR (TATMS)	2011-11-08 to 2017-03-08	V1	0.273	Completed on Dec.		
ATMS	SDR (SATMS)	2011-11-08 to 2017-03-08	V1	0.289			
	GEO (GATMO)	2011-11-08 to 2017-03-08	V1	0.283	30, 2021		
	GCRSO	2012-02-20 to 2020-01-29	V2	0.369	Completed on Feb.		
CrIS	SCRIS	2012-02-20 to 2020-01-29	V2	67.994			
	SCRIF	SCRIF 2014-12-04 to 2020-01-29 V2		74.455	25, 2022		
	TC (SOMTC, GOTCO)	2012-01-30 to 2018-09-30	V1	1.2	Completed on Mar. 4,		
OMPS	NP (SOMPS, GONPO)	2012-01-25 to 2017-03-08	V1	0.134	2022		
01450	NP (SOMPS, GONPO)	2012-01-25 to 2021-06-30	V2	0.246	Completed on Mar. 9,		
OMPS	TC (SOMTC, GOTCO)	2012-01-30 to 2021-06-30	V2	1.695	2022		
VIIRS	VIIRS ALL SDR	2012-01-02 to 2020-04-30	V2	1615	Completed 47.39%		
Total				1764.65			



# **ICVS**

#### Accomplishments / Events:

- ٠ Created password protected NOAA-21 instrument and data quality monitoring web site for non-NOAA cal/val team members. Created unique user/password combination for each individual to support NOAA-21 post-launch cal/val activities.
- Updated ICVS LTM modules for NOAA-21 post-launch status monitoring for ATMS, CrIS, OMPS, and VIIRS. For example, produce J2VIIRS RGB true color images over google earth app to demonstrate the VIIRS SDR data quality and J2 and add the functions to monitor J2 OMPS NM/NP instrument temperature and other parameters.
- Developed NOAA-21 spacecraft telemetry and diary RDR processing packages and updated the on-orbit spacecraft telemetry health status monitoring modules to support NOAA-21 post-launch cal/val activities.
- Developed NOAA-21 OMPS limb profiler instrument health status and science data quality monitoring package and used pre-٠ launch testing data to demonstrate the NRT monitoring ability.
- Provided intensive supports to the STAR SDR teams for various J2 SDR early-orbit analysis activities and ATMS beta maturity review.
- Developed JPSS spacecraft attitude monitoring package using spacecraft diary ephemeris and attitude packets to replace the attitude monitoring using instrument geolocation data, which is highly dependent on the instrument operational status.
- Transitioned ATMS limb corrected TDR global map production package from EDR imagery team and made both S-NPP and NOAA-21 ATMS limb corrected TDR global map generated in NRT and demonstrated in ICVS beta web site.

Original

Date

Dec-22

Feb-23

Jul-23

Sep-23

Sep-23

Sep-23

Forecast

Date

Dec-22

Feb-23

Jul-23

Sep-23

Sep-23

Sep-23

- Initialized the Deep convective cloud (DCC) method to monitor OMPS TC radiance long-term stability.
- Revise the manuscript about ATMS AI manuscript per reviewers' comments.

Milestones

Support J2 Launch and PLT SDR readiness

for spacecraft and five sensors

provide timely anomaly reports

VIIRS)

data

and PLT activities

Develop ICVS JPSS-2 modules to support J2

RDR/SDR PCT activities for spacecraft and five

sensors (ATMS, CrIS, OMPS-NM, OMPS-NP, and

Develop new modules to support the J2 SDR Reviews

Develop the ICVS regional monitoring modules for five sensors to detect regional anomaly features of SDR

J2 ICVS integration with SNPP&NOAA-20; J2 Prelaunch, launch, and post-launch RDR/SDR readiness

Update the ICVS-Anomaly Impact Watch Portal;

Overall	Status:

	Green <sup>1</sup> (Completed)	Blue <sup>2</sup> (On-Schedule)	Yellow <sup>3</sup> (Caution)	Red <sup>4</sup> (Critical)	Reason for Deviation
Cost / Budget		х			
Technical / Programmatic		х			
Schedule		х			

Project has completed. 1.

2. Project is within budget, scope and on schedule.

З. Project has deviated slightly from the plan but should recover.

Project has fallen significantly behind schedule, and/or significantly over budget. 4.

#### Issues/Risks:

Select a parameter:

Spece
 ATMS:
 Cris F
 Vens
 Costro
 Costro
 Costro


None

Highlights:

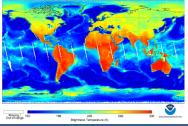
#### Significantly contribute to STAR SDR Teams



# ISVS BETA alibration / Va NOAA-21 ATMS SDR Ch.1 23.8 GHz OV-POL (C) NOAA-20 ATMS I



nb corrected TDR global map at ascending node on 11/30/2022 NOAA-20 - ATMS Limb-Corrected TDR - Channel 1 Ascending



NOAA JPSS Program Office Monthly • OFFICIAL USE ONLY

Variance

Explanation

Actual

Completion

Date

November 2022



# **VIIRS Imagery**

November 2022

## Accomplishments / Events:

- VIIRS CONUS-sector imagery files and RGB configurations delivered to NWS/FDTD for display in FDTD Cloud AWIPS
- Recent VIIRS Imagery Presentations
  - Bill Line, Satellite Book Club Webinar, "Applications of Satellite Imagery During Winter Weather Scenarios", <u>Link</u>
- Recent VIIRS Imagery Blog Posts
  - Nov 2022 New York Lake Effect Snow Event
  - Mauna Loa Eruption
- Recent VIIRS Imagery Social Media Posts
  - VIIRS RGB captures CO snow cover
    - VIIRS NCC shows snow cover at night
  - VIIRS RGB shows results of LES storm in New York
- Continued efforts to develop a CONUS sector for VIIRS Imagery on Polar SLIDER
  - Images are being generated, display infrastructure work continues

	Green <sup>1</sup> (Completed)	Blue <sup>2</sup> (On-Schedule)	Yellow <sup>3</sup> (Caution)	Red <sup>4</sup> (Critical)	Reason for Deviation
Cost / Budget		х			
Technical / Programmatic		x			
Schedule		х			

1. Project has completed.

2. Project is within budget, scope and on schedule.

3. Project has deviated slightly from the plan but should recover.

4. Project has fallen significantly behind schedule, and/or significantly over budget.

#### Issues/Risks:

Milestones	Original Date	Forecast Date	Actual Completion Date	Variance Explanation
Deliver NOAA-21 VIIRS "First Light" EDR Imagery	Dec-22	Dec-22		
Participate in N-21 VIIRS EDR Imagery Maturity Reviews ( P:Feb-23, V:May-23)				
FY23 Program Management Review	Jun-23	Jun-23		
NCC LUT Development Capability	Sep-23	Sep-23		
New Imagery products or product enhancements (display on SLIDER)	Sep-23	Sep-23	continuing	
Realtime Imagery monitoring and display systems (SLIDER, etc.)	Sep-23	Sep-23	continuing	
Interesting VIIRS Imagery to Social Media and Blogs	Sep-23	Sep-23	continuing	
McIDAS-X/V Enhancements for processing/display of VIIRS Imagery	Sep-23	Sep-23	continuing	
Block 2.3 Mx builds deploy regression review/checkout (Mx	8:Apr-2	3,)		

## Highlights: Image of the Month




Figure: 28 Nov 2022 NOAA-20 DNB-NCC product revealed the very bright light emitted from Mauna Loa Volcano Eruption lava flow overnight.



# Clouds

## Accomplishments / Events:

- The CIRA team released a new CONUS domain on the experimental aviation website with the addition of ABI, which is based on Python-coded 3D cloud data processing transitioned from VIIRS to ABI. The user quick guide has been updated accordingly with a few website updates, which will be finalized with user feedback from the Aviation Initiative participants.
- VIIRS cloud cross-sections were provided to NTSB for a fatal aircraft accident investigation occurred near Cordova, Alaska on Oct 16 at 2226 UTC (Piper PA-32-260).
- The Cloud team is preparing for evaluations from NOAA-21 for beta (March '23 or CM, June '23 for other products) and provisional (July 2023, which will be from NDE-IT

## **Overall Status:**

	Green <sup>1</sup> (Completed)	Blue <sup>2</sup> (On-Schedule)	Yellow <sup>3</sup> (Caution)	Red <sup>4</sup> (Critical)	Reason for Deviation
Cost / Budget		х			
Technical / Programmatic		х			
Schedule		Х			

1. Project has completed.

2. Project is within budget, scope and on schedule.

3. Project has deviated slightly from the plan but should recover.

4. Project has fallen significantly behind schedule, and/or significantly over budget.

#### <u>lssues/Risks:</u>

None

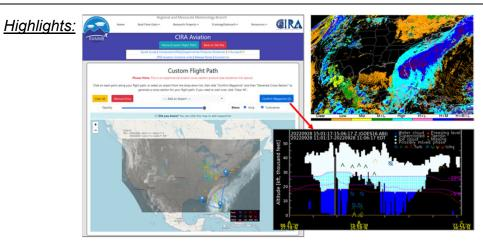


Figure 1. CIRA's experimental aviation website (https://aviation.cira.colostate.edu/) for custom cloud vertical crosssections with a new CONUS domain using GOES-16 ABI data based on 3D cloud data processing codes transitioned from VIIRS. A cloud vertical cross-section along a sample path of New Orleans-Miami-Washington D.C. through Hurricane Ian is shown with Cloud Layers available in CIRA's SLIDER (1501 UTC 28 Sep 2022)..

•	
NOAA JPSS Program Office Month	V • OFFICIAL USE ONLY

Milestones	Original Date	Forecast Date	Actual Completion Date	Variance Explanation
Develop VIIRS/CALIOP validation tools for JPSS-2	Dec-22	Dec-22		
Integrate latest Enterprise Cloud Mask (ECM) version within NDE	Dec-22	Dec-22		
Prepare Cloud Base Height (CBH)/Cloud Cover Layers (CCL) algorithm transition and operation for JPSS-2	Jan-23	Jan-23		
Integrate new ECM lookup table to allow easier threshold changes	Mar-23	Mar-23		
JPSS-2 Beta Review (ECM)	Apr-23	Apr-23		
Validate CCL that was recently delivered, especially convective/supercooled layers as part of CCL Beta review	Jul-23	Jul-23		
NOAA-21 Cloud Products Beta Maturity	Jul-23	Jul-23		
NOAA-21 Cloud Products Provisional Maturity	Aug-23	Aug-23		

#### 24

November 2022



# Aerosol

## Accomplishments / Events:

• A Nature news story, "How a dangerous stew of air pollution is choking the United States", (https://www.nature.com/articles/d41586-022-04333-9) used material from a paper co-authored by S. Kondragunta, who provided fire emissions for model simulation and VIIRS AOD for comparison.

• *Application of Machine learning*: Used the Amazon SageMaker Data Wrangler to evaluate training data used for deriving spectral surface reflectance relationships in a machine learning algorithm; detected outliers; ranked importance of input variables.

• Examined quality of out-of-domain AI predictions of surface reflectances for potential improvement of VIIRS AOD retrievals.

Milestones	Original Date	Forecast Date	Actual Completion Date	Variance Explanation
NOAA-21 Aerosol Products (ADP, AOD) Beta Maturity	Mar-23 Apr-23	Mar-23 Apr-23		
NOAA-21 Aerosol Products (ADP, AOD) Provisional Maturity	Aug-23 Sep-23	Aug-23 Sep-23		
Update to a faster version AI-based surface- reflectance-relationship algorithm (ML-SFRA)	Jun-23	Jun-23		
Develop "smoke AOD and smoke concentration" product for health impact studies	Jul-23	Jul-23		
Maintain and continue reprocessed ADR product	Jul-23	Jul-23		
Work with ASSIST team in delivering DAPs associated with algorithm updates	Sep-23	Sep-23		

## Overall Status:

	Green <sup>1</sup> (Completed)	Blue <sup>2</sup> (On-Schedule)	Yellow <sup>3</sup> (Caution)	Red <sup>4</sup> (Critical)	Reason for Deviation
Cost / Budget		х			
Technical / Programmatic		х			
Schedule		х			

1. Project has completed.

2. Project is within budget, scope and on schedule.

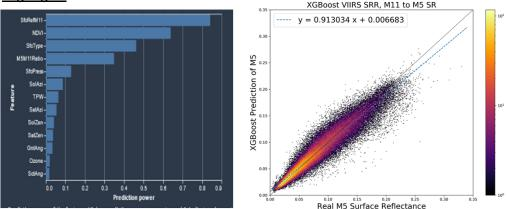
3. Project has deviated slightly from the plan but should recover.

4. Project has fallen significantly behind schedule, and/or significantly over budget.

#### Issues/Risks:

No risks

## <u>Highlight:</u>



*Left*: Example of importance of inputs for predicting surface reflectance. *Right*: VIIRS M5 XGBoost-predicted surface reflectance vs. true reflectance; used as control in out-of-domain predictions.



# **Volcanic Ash**

#### Accomplishments / Events:

- Routine validation of existing JPSS volcanic ash EDRs from current sensors and JPSS-2 will continue as needed, including support for ASSISTT/NDE evaluations. VOLCAT is long-term plan.
- NESDIS is featuring volcano-related products, including some from JPSS, in recent press releases associated with Mauna Loa eruption
- Utility of JPSS-based Sulfur Dioxide Detections: NOAA-20 VIIRS + CrlS instruments are routinely processed experimentally at UW-CIMSS in near real-time. On November 28, 2022 the Mauna Loa volcano in Hawaii erupted for the first time since 1984 at approximately 0940 UTC (VOLCAT geostationary alerts from GOES-17 and Himawari-8 alerted the explosive cloud growth, not shown). At 1136 UTC NOAA-20 observed the volcanic cloud and the VOLCAT system produced an SO2 alert (see figure), which provided a very early estimate of the total SO2 mass loading. The VOLCAT VIIRS+CrlS based total SO2 mass loading estimate for the cloud at that time was around 24 kt. The VOLCAT products were used by the Washington VAAC and the USGS-Hawaiian Volcano Observatory.
- Quality/Oversight Continued to ensure high quality Volcanic Ash retrievals from EDR algorithms and VOLCAT. Routine
  validation of existing JPSS volcanic ash EDRs from current sensors and JPSS-2 will continue as needed, including support
  for ASSISTT/NDE evaluations. VOLCAT is long-term plan. Recently we assessed J2 DAPs Volcanic Ash EDR output run
  on JPSS-2 proxy data and found the output was as expected and posed no concerns moving forward.

Milestones	Original Date	Forecast Date	Actual Completion Date	Variance Explanation
Develop updated user training material	May-23	May-23		
Improve VIIRS volcanic ash plume identification and extraction	Jun-23	Jun-23		
Improve near source VIIRS volcanic ash height information	Jul-23	Jul-23		
NOAA-21 Volcanic Ash Beta Maturity	Jul-23	Jul-23		
NOAA-21 Volcanic Ash Provisional Maturity	Aug-23	Aug-23		
Maintain and monitor quality of volcanic ash EDR and JPSS-based products in VOLCAT	Sep-23	Sep-23		

## **Overall Status:**

	Green <sup>1</sup> (Completed)	Blue <sup>2</sup> (On-Schedule)	Yellow <sup>3</sup> (Caution)	Red <sup>4</sup> (Critical)	Reason for Deviation
Cost / Budget		х			
Technical / Programmatic		х			
Schedule		х			

1. Project has completed.

2. Project is within budget, scope and on schedule.

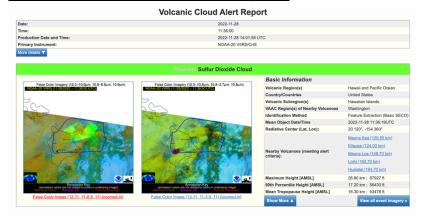
3. Project has deviated slightly from the plan but should recover.

4. Project has fallen significantly behind schedule, and/or significantly over budget.

#### Issues/Risks:

None

## <u>Highlights: NOAA-20 VIIRS+CrIS observations near Mauna Loa at 1136</u> <u>UTC on November 28 2022 provided early SO<sub>2</sub> mass loading estimates</u> for the new Mauna Loa volcanic eruption.



November 2022



# Cryosphere

#### November 2022

#### Accomplishments / Events:

Automated system to generate and archive hi-res VIIRS images. We have implemented an automated system to generate and archive JPSS VIIRS high spatial resolution images in GeoTIFF format for both individual overpasses and daily composite over the Arctic and Antarctic regions. The JPSS VIIRS M-band Level 1B data are remapped to 1 km Equal-Area Scalable Earth (EASE) Grids version 2, and Brightness Temperature (M15), and visible reflectance (M5), and true-color RGB images are produced daily and subsequently archived for cal/val and other research applications. Future work includes adding JPSS-2 VIIRS, improvement in the composition approach for a smoother daily composite image, higher spatial resolution images at 0.5 km using VIIRS I-band data, and display of the GeoTIFF images with GIS software, e.g. RealEarth.

May-23	May 00		
	May-23		
Aug-23	Aug-23		
Sep-23	Sep-23		
Sep-23	Sep-23		
Sep-23	Sep-23		
Sep-23	May-23		
	Sep-23 Sep-23 Sep-23 Sep-23	Sep-23         Sep-23           Sep-23         Sep-23           Sep-23         Sep-23           Sep-23         May-23           Sep-23         Image: Comparison of the comparison of	Sep-23         Sep-23           Sep-23         Sep-23           Sep-23         Sep-23           Sep-23         Sep-23

## **Overall Status:**

	Green <sup>1</sup> (Completed)	Blue <sup>2</sup> (On-Schedule)	Yellow <sup>3</sup> (Caution)	Red <sup>4</sup> (Critical)	Reason for Deviation
Cost / Budget		х			
Technical / Programmatic		х			
Schedule		х			

1. Project has completed.

2. Project is within budget, scope and on schedule.


3. Project has deviated slightly from the plan but should recover.

4. Project has fallen significantly behind schedule, and/or significantly over budget.

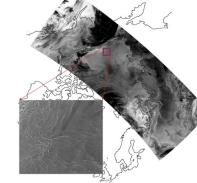
#### <u>Issues/Risks:</u>

None

#### <u>Highlight: Automated system to generate and archive hi-res VIIRS</u> images



(b) NOAA-20 VIIRS 11 μm Brightness Temperature 21:59-22:20 UTC on November 15, 2022





# **Active Fires**

#### November 2022

## Accomplishments / Events:

- Worked with JSTAR Mapper Team to ingest of NOAA-21 ready I-band product, in operations since October 18. Delivered NOAA-21 ready M-band baseline code.
- Continued the evaluation of the VIIRS active fire processing capability within the Enterprise Fire system; eFIRE V1r2.7 was delivered on 11/12/2022
- Key paper published on downstream use of the VIIRS AF product: F Li, X Zhang, S Kondragunta, X Lu, I Csiszar, C C Schmidt, Hourly biomass burning emissions product from blended geostationary and polar-orbiting satellites for air quality forecasting applications, <u>https://doi.org/10.1016/j.rse.2022.113237</u>.
- Presented at the JPSS-2 User Readiness Meeting on 11/9/2022
- · Performed validation and cross-check against MASTER and VOLCAT detections.

Milestones	Original Date	Forecast Date	Actual Completion Date	Variance Explanation
NOAA-21 Beta Maturity	May-23	May-23		
NOAA-21 Provisional Maturity	Aug-23	Aug-23		
NOAA-21 post-launch testing towards Provisional Maturity	Mar-23	Mar-23		
I-band algorithm improvements for non-optimal conditions and ATBD updates	Sep-23	Sep-23		
Science code updates to ASSIST/CSPP for eFire for NDE/NCCF	Sep-23	Sep-23		
Reactive maintenance of Suomi NPP and NOAA-20 M- band and I-band NDE products	Sep-23	Sep-23		
LTM & Anomaly Resolution (L) with Suomi NPP / NOAA-20 data analysis and feedback	Sep-23	Sep-23		

## **Overall Status:**

	Green <sup>1</sup> (Completed)	Blue <sup>2</sup> (On-Schedule)	Yellow <sup>3</sup> (Caution)	Red <sup>4</sup> (Critical)	Reason for Deviation
Cost / Budget		х			
Technical / Programmatic		х			
Schedule		х			

1. Project has completed.

2. Project is within budget, scope and on schedule.

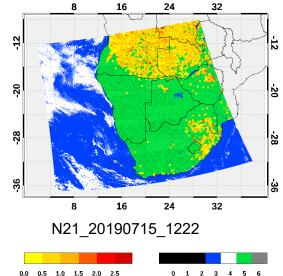
3. Project has deviated slightly from the plan but should recover.

4. Project has fallen significantly behind schedule, and/or significantly over budget.

#### Issues/Risks:

# <u>Highlight: Proxy NOAA-21</u> <u>I-band Active Fire Data</u> <sup>ទ្</sup>

Example of proxy NOAA-21 VIIRS I-band active fire mask and fire radiative power, generated by the STAR version of the code now in NDE operations



log(FRP)

Fire Mask



# Surface Type

## Accomplishments / Events:

- STAR-UMD VIIRS Surface Type team has downloaded and processed S-NPP and NOAA-20 VIIRS daily granule surface reflectance data acquired in October and November of 2022 for the production of AST-2022.
- The team is developing a 250m global surface water fraction product, whose spatial resolution will be 16 times finer than a 1km version the team produced before:
  - This finer resolution product was requested by Dr. Michael Barlage of EMC and other NOAA users
  - The team has conducted a thorough literature review to identify newly available global land cover products at 10m 30m resolutions.
  - The team has downloaded the identified products and used them to produce a preliminary 250m water surface fraction product (see the Highlights in this slide):
    - Trillions of 10m 30m pixels were processed to produce this preliminary product.

Milestones	Original Date	Forecast Date	Actual Completion Date	Variance Explanation
Develop a 250m global water surface fraction product	Feb-23	Feb-23		
Complete global monthly composites for each of 2022 months	Each M.	Each M.		
Generate global annual classification metrics	May-23	May-23		
AST22 of IGBP 17 type map	Aug-23	Aug-23		
AST22 for EMC 20 type map	Aug-23	Aug-23		
AST22 Validation Statistics and delivery to JSTAR and users	Sept-23	Sept-23		

## Overall Status:

	Green <sup>1</sup> (Completed)	Blue <sup>2</sup> (On-Schedule)	Yellow <sup>3</sup> (Caution)	Red <sup>4</sup> (Critical)	Reason for Deviation
Cost / Budget		х			
Technical / Programmatic		х			
Schedule		х			

1. Project has completed.

2. Project is within budget, scope and on schedule.

3. Project has deviated slightly from the plan but should recover.

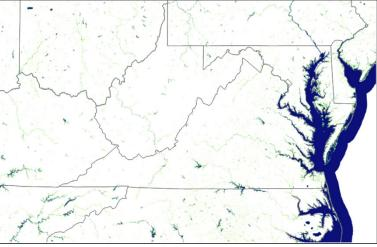
4. Project has fallen significantly behind schedule, and/or significantly over budget.

#### Issues/Risks:

None

## Highlights: Development of A Global 250m Water Surface Fraction Product

High resolution mapping of surface water is a key requirement for improving the capability and accuracy of many NOAA models. To address this requirement, the surface type team is developing a global 250m water sur-face fraction product. This screenshot of a pre-liminary product developed by the team shows that the product can provide much needed details on surface water distribution for rivers, lakes, and the coastal region.





# **Surface Reflectance**

November 2022

## Accomplishments / Events:

- Continue the SR monitoring and validation using the routine tools, check the recent performance.
- Got the new LUT from NASA science team, generate test SR data at AERONET using current LUT and new LUT respectively.
- Inter-comparison between two SR subsets using different LUT, validated the test data against AERONET based SR and evaluate the new LUT performance.
- Collected the matched NASA VNP09 SR data to check the consistence of the new SR data with NASA product.
- Follow up and check the JPSS2 data.

Milestones	Original Date	Forecast Date	Actual Completion Date	Variance Explanation
SR LUT update and Test for SNPP, NOAA20 and J2	Oct-22	Nov-22	Nov-22	
SNPP & N20 consistency analysis and correction.	Dec-22	Dec-22		
SR beta review for JPSS-2	May-23	May-23		
DAP update and delivery, if needed	Apr-23	May-23		
JPSS program Annual review	May-23	Jun-23		
JPSS-2 SR provisional Review	Aug-23	Aug-23		

## **Overall Status:**

	Green <sup>1</sup> (Completed)	Blue <sup>2</sup> (On-Schedule)	Yellow <sup>3</sup> (Caution)	Red <sup>4</sup> (Critical)	Reason for Deviation
Cost / Budget		х			
Technical / Programmatic		х			
Schedule		Х			

1. Project has completed.

13 M1 M2 M3

11 12

2. Project is within budget, scope and on schedule.

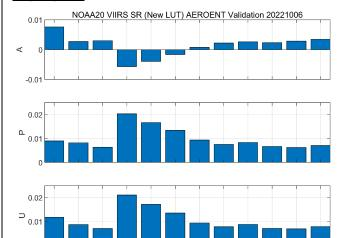
3. Project has deviated slightly from the plan but should recover.

4. Project has fallen significantly behind schedule, and/or significantly over budget.

#### Issues/Risks:

None

## <u>Highlights:</u>



SR generated using the new LUT validated against AERONET SR: the APU statistic for each band, the precision is close to current LUT, but there is difference in accuracy.

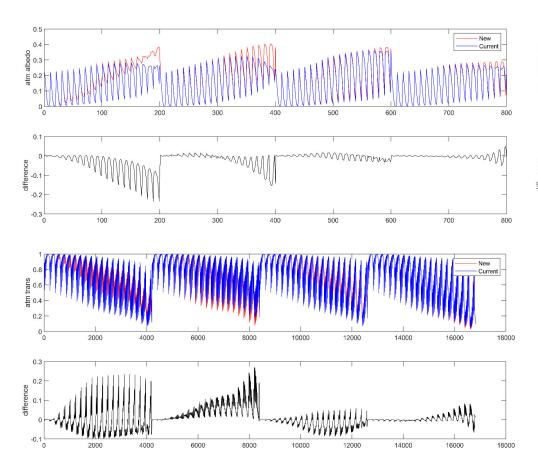


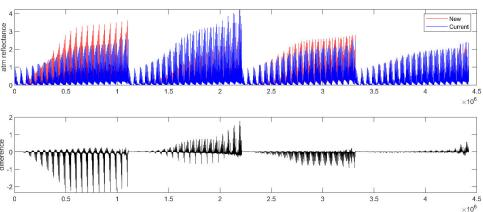
# LUT parameters Comparison between Current and New

LUT

November 2022

The LUT value comparison between the new and current LUT





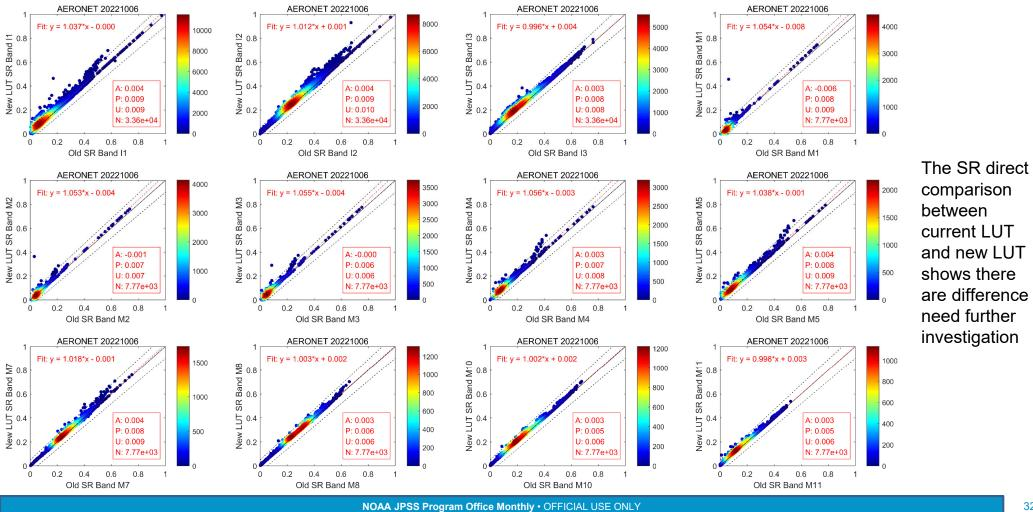
- Atmospheric albedo (top left)
- Atmospheric reflectance (top right)
- Transmittance (bottom left)

The direct comparison show the LUT value difference, particularly for the first aerosol model (Dust)



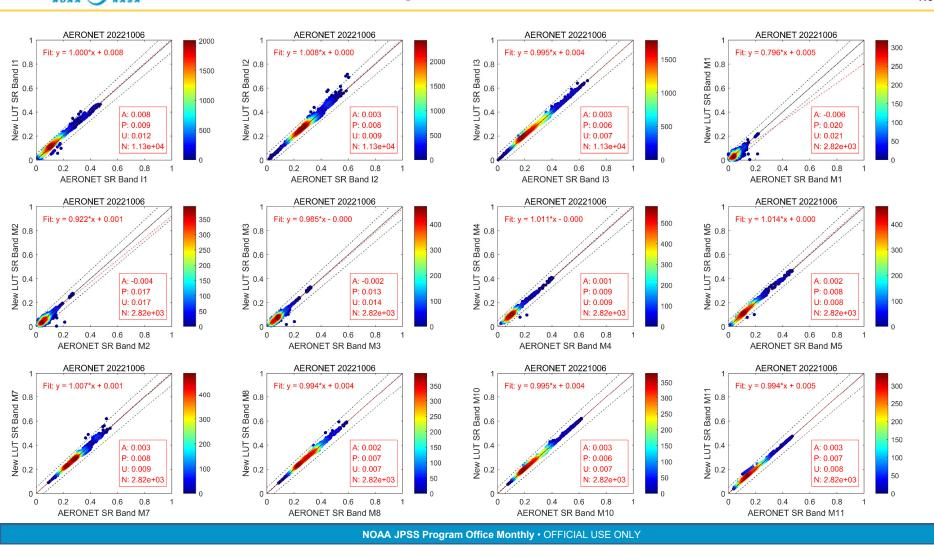
# SR Comparison between Current LUT and New LUT

November 2022



# SR Using New LUT validation at AERONET

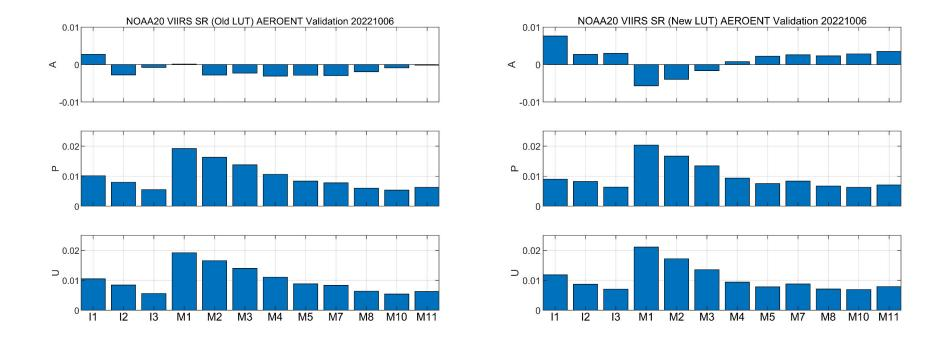
November 2022





# SR Comparison between Current LUT and New LUT

November 2022



The Precision is very similar, but the accuracy has obvious difference, overall the current LUT is more close to the AERONET SR.



# Land Surface Temperature

November 2022

## Accomplishments / Events:

- Attended the Gitlab training workshop.
- Generated the monthly mean soil moisture data and upscaled the diurnal land surface temperature range(DTR) data to be the same spatial resolution as soil moisture. Correlation analysis is conducted between upscaled monthly mean DTR and soil moisture(slide 2)
- Code preparation for J2 data digestion and comparison analysis. Updated related data plot functions, added the flexible granule merge function, inter-comparison between polar satellite LSTs(slide 3) and between GEO e.g. ABI LST and LEO e.g. VIIRS LST.(slide 4)
- Conducted the VIIRS LST validation with ARM observations. The ground data anomaly • is observed and confirmed. (slide 5)
- User engagement activities
- Reviewed a manuscript on the Landsat LST validation. .

Milestones	Original Date	Forecast Date	Actual Completion Date	Variance Explanation
Annual products performance report for L2 and L3 VIIRS LST	Dec-22	Dec-22		
Beta review of the NOAA-21 LST	May-23	May-23		
All weather LST update	May-23	May-23		
FY24 Program Management Review	Jun-23	Jun-23		
Routine monitoring tool and its update	Jul-23	Jul-23		
DAP for NOAA-21 if needed	Aug-23	Aug-23		
Provisional review of the NOAA-21 LST	Sep-23	Sep-23		

## **Overall Status:**

	Green <sup>1</sup> (Completed)	Blue <sup>2</sup> (On-Schedule)	Yellow <sup>3</sup> (Caution)	Red <sup>4</sup> (Critical)	Reason for Deviation
Cost / Budget		х			
Technical / Programmatic		х			
Schedule		х			

Project has completed. 1.

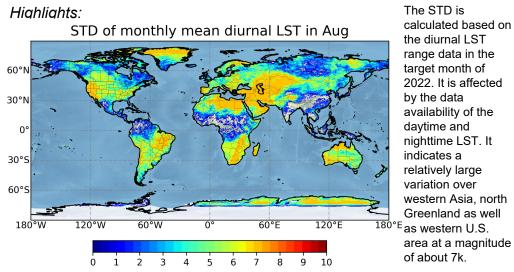
2. Project is within budget, scope and on schedule.

З. Project has deviated slightly from the plan but should recover.

Project has fallen significantly behind schedule, and/or significantly over budget. 4.

#### Issues/Risks:

None



2022. It is affected western Asia, north Greenland as well area at a magnitude

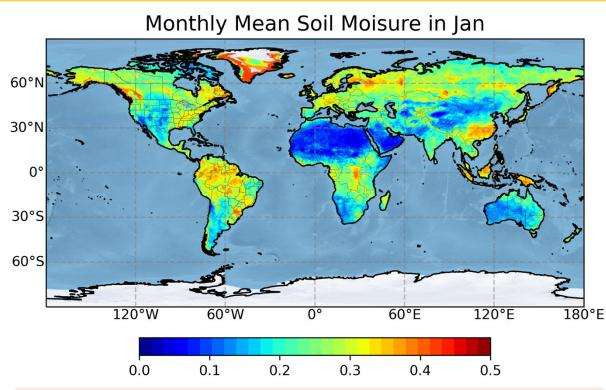
NOAA JPSS Program Office Monthly • OFFICIAL USE ONLY

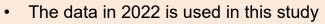
35



# Correlation between monthly mean DTR and soil moisture

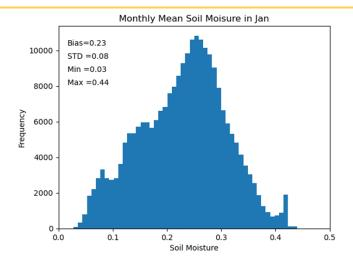
ONLY





- Correlation is calculated based on the monthly mean Diurnal Temperature Range(DTR) DTR and soil moisture data
- Correlation coefficient is 0.85 on average, which indicates a strong positive correlation between Diurnal Temperature Range(DTR) and soil moisture (1D data)

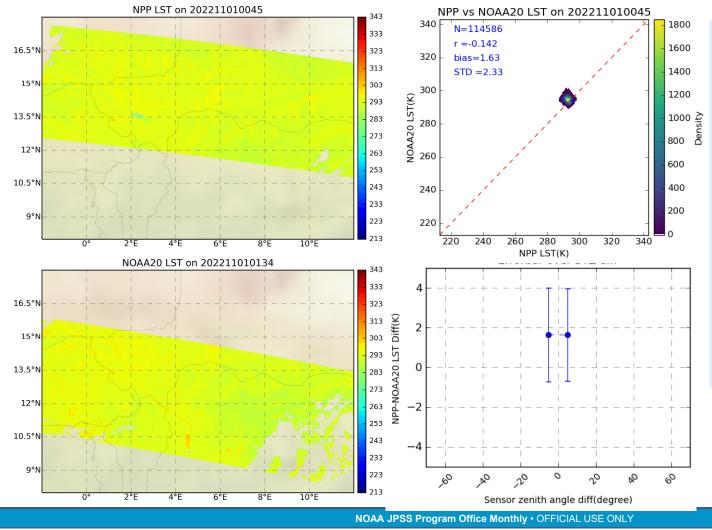
NUAA JESS FLOURANT OTHCE WORTH



Months	Correlation
01	0.76
02	0.80
03	0.85
04	0.878
05	0.88
06	0.879
07	0.88
08	0.845
09	0.866
Average	0.85
09	0.866



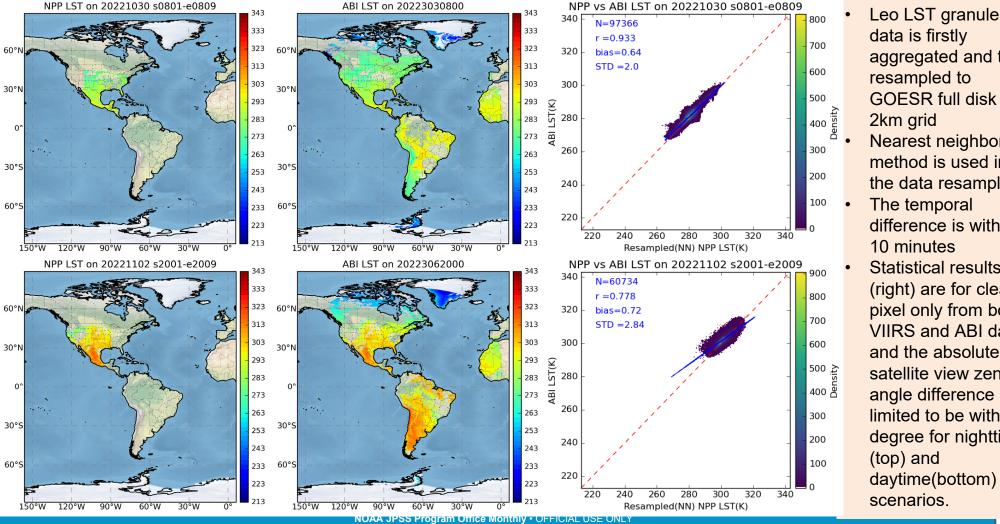
# Satellite LST inter-comparison between LEO- granule level



- The code is added for the intercomparison between LEO satellite LSTs e.g. SNPP, NOAA20 and NOAA21 LST.
- The example shows the intercomparison between SNPP and NOAA20 LST. Left figures show the granule map. The top right figure shows the difference statistics and bottom right shows the error bar over sensor zenith angle difference.

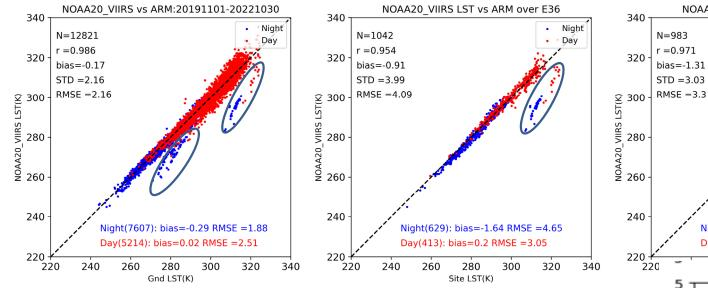


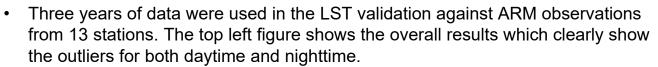
# **Cross-comparison between ABI LST and SNPP VIIRS LST**



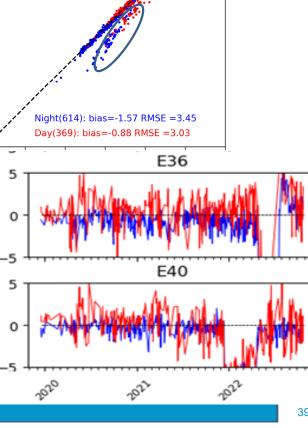
- data is firstly aggregated and then resampled to GOESR full disk 2km grid Nearest neighbor method is used in the data resampling
- The temporal difference is within 10 minutes
- Statistical results (right) are for clear pixel only from both VIIRS and ABI data and the absolute satellite view zenith angle difference is limited to be within 5 degree for nighttime (top) and daytime(bottom) scenarios.

NOAA20 LST validation against ARM observations





The time series analysis(bottom right) indicates the period of abnormality. The ground data anomaly is confirmed from the ARM data quality record which mentioned the instrument issue between May 5, 2022, and July 22, 2022, over the E36 site and the cable connection issue between August 9, 2022, and September 2, 2022, over E40 site. However, the possible ground data anomaly at the beginning of 2022 is not reported over the E40 site.



NOAA20 VIIRS LST vs ARM over E40

Night

Dav



## Surface Albedo

#### Accomplishments / Events:

- Supported test of VIIRS v2r2 algorithm in ASSISTT and NDE
  - VIIRS climatology data was deployed in ASSISTT and NDE
  - Achieved consistency in offline LSA output between local and ASSISTT/NDE respectively
  - Found the problem in NDE production rule and offline feeding to online process
- Generated VIIRS global NBAR data (September of 2022) to vegetation team's request
- Multi-parameter anomaly correlation analysis over CONUS

	Green <sup>1</sup> (Completed)	Blue <sup>2</sup> (On-Schedule)	Yellow <sup>3</sup> (Caution)	Red <sup>4</sup> (Critical)	Reason for Deviation
Cost / Budget		х			
Technical / Programmatic		x			
Schedule		х			

Project is within budget, scope and on schedule.
 Project has deviated slightly from the plan but should recover.

Project has deviated signify from the plan but should recover.
 Project has fallen significantly behind schedule, and/or significantly over budget.

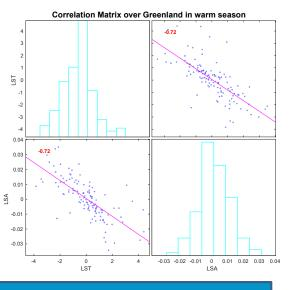
#### <u>Issues/Risks:</u>

Overall Status

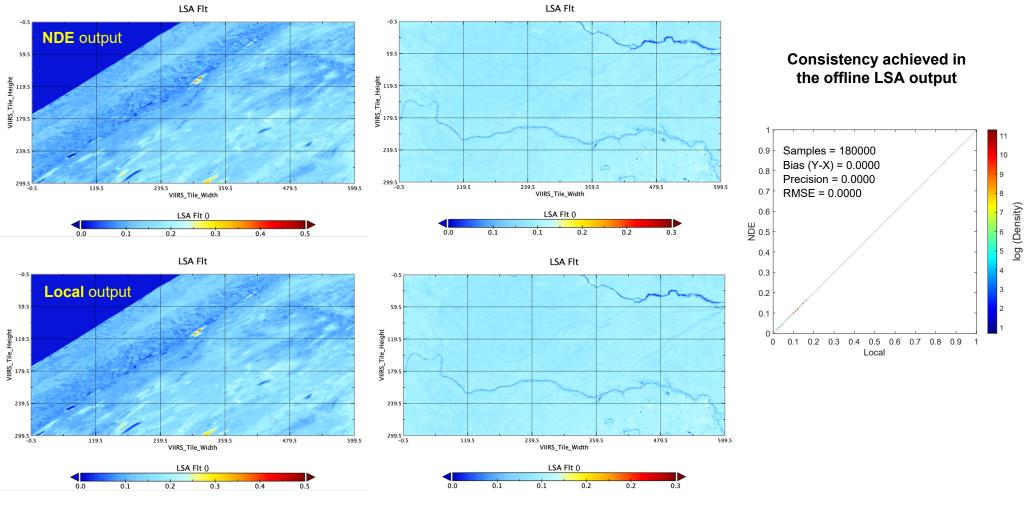
Milestones	Original Date	Forecast Date	Actual Completion Date	Variance Explanation
Beta review of the NOAA-21 albedo	May-23	May-23		
DAP for NOAA-21 if needed	Aug-23	Aug-23		
Provisional review of NOAA-21 LST	Sep-23	Sep-23		

#### <u>Highlights:</u>

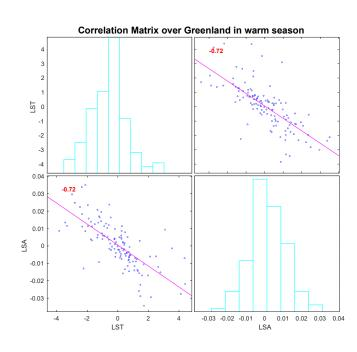
Higher temperature – more melt -- lower albedo (Ice-albedo feedback also related) in Greenland from satellite product anomaly

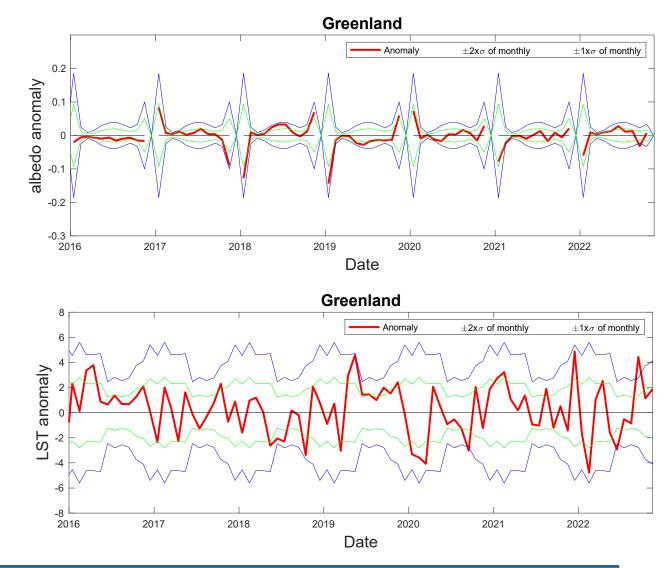


# Reached consistency in offline LSA between Local and NDE after albedo climatology update



Ice-albedo feedback observed in Greenland from longterm satellite product anomaly





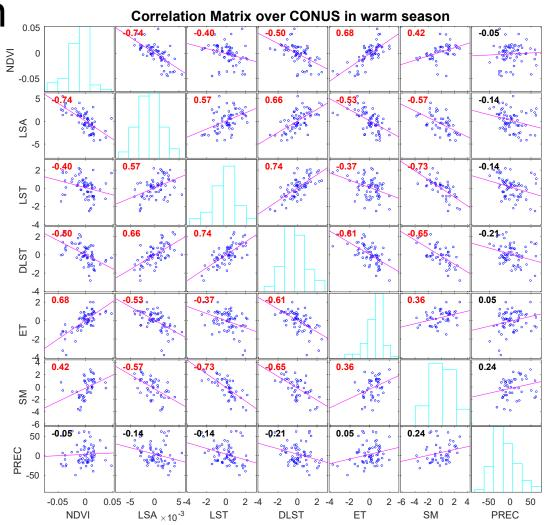
# Anomaly correlation - CONUS

Dataset in the following analysis:

- Climatology of each parameter is since 2012 except soil moisture
- Anomaly used here is since 2015, restricted by availability of soil moisture

#### Features

- NDVI vs. LSA (reduce)
- LST vs. NDVI (suppress in warm season)
- NDVI vs. ET (increase)
- SM vs. NDVI (increase)
- Diurnal LST vs. ET (suppress)
- LST vs. SM (reduce)
- A smaller range is more recommended for precipitation analysis





## **Vegetation Index and Green Vegetation Fraction**

November 2022

#### Accomplishments / Events:

- Generated 7 year climatology of top of canopy NDVI and EVI for the month of September.
- Generated September 2022 mean VIs and compared to September VI climatology.
- Produced VIIRS monthly GVF anomaly maps for October 2022 and found that GVF is lower than average year in large area of Europe and southwest of China

	<u>tus:</u>				
	Green <sup>1</sup> (Completed)	Blue <sup>2</sup> (On-Schedule)	Yellow <sup>3</sup> (Caution)	Red <sup>4</sup> (Critical)	Reason for Deviation
Cost / Budget		х			
Technical / Programmatic		х			
Schedule		Х			
3. Project has d	hin budget, scope leviated slightly fr	e and on schedule. om the plan but sho behind schedule, a		ntly over budg	et.
<u>Issues/Risks</u>	<u>):</u>				
None					
Blue repres		is seen in bo IDVI anomaly		ets in Oct	ober 2022.
-	-			Red rep	resents high GVF anon

Milestones	Original Date	Forecast Date	Actual Completion Date	Variance Explanation
1km global VIIRS VI and GVF code ready for delivery	Dec-22	Dec-22		
Report on methods for improving consistency between ABI and VIIRS VI	Feb-23	Feb-23		
NOAA-21 NVPS products Beta Maturity	May- 23	May-23		
FY24 Program Management Review	Jun-23	Jun-23		
Annual algorithms/ products performance report	Aug-23	Aug-23		
Calibration/ Validation update for SNPP and NOAA20 VI and GVF products,	Sep-23	Sep-23		
Ongoing support for JPSS-2 pre- and post-launch testing	Sep-23	Sep-23		

# Procedure for generation of October NDVI and EVI climatology

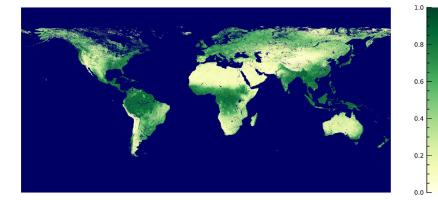
- Assemble reflectance/ VI tiles from GVF intermediate data into global weekly data sets (4 per month)
- Find mean VI values for each October of 7 previous years (2012-2019, except 2014, which was not available)
- Calculate mean of these mean values to obtain October mean climatology
- Find mean VI values from 4 weeks in October 2022 and make difference images relative to October mean climatology

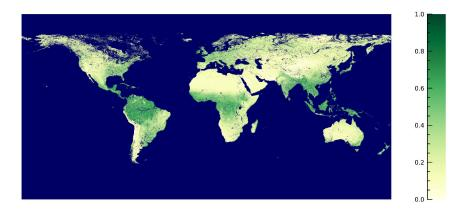
# October climatology (7 years)

NDVI

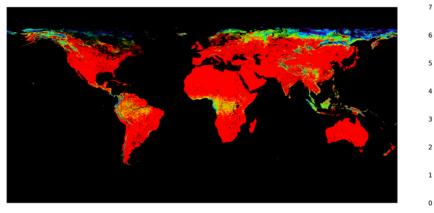
-







# Count of available pixels



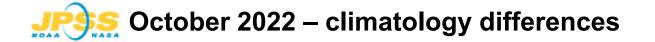


# NDVI



# EVI



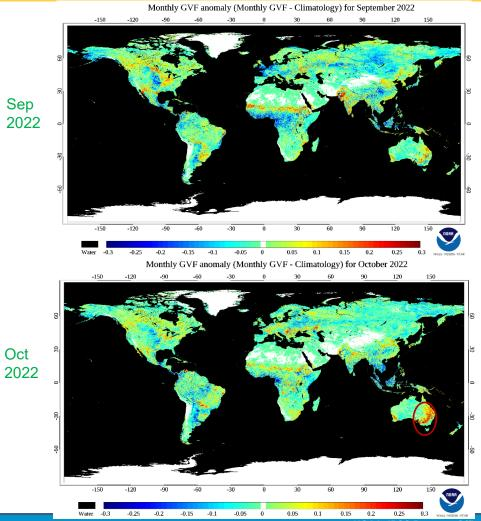


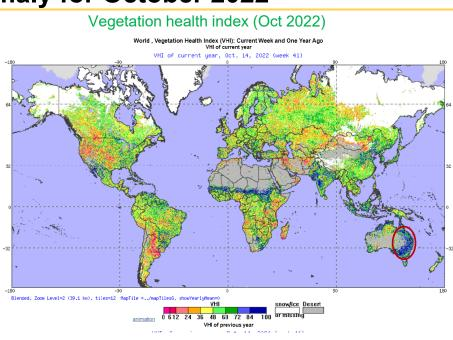
# NDVI EVI

- VI greater than average in eastern Australia: La Niña
- VI less than average in central/ southern North America: heat and drought
- VI less than average in central/ southern South America: cause unknown
- VI difference pattern in Africa (high in north and south, low near equator): cause unknown



# VIIRS GVF anomaly for October 2022



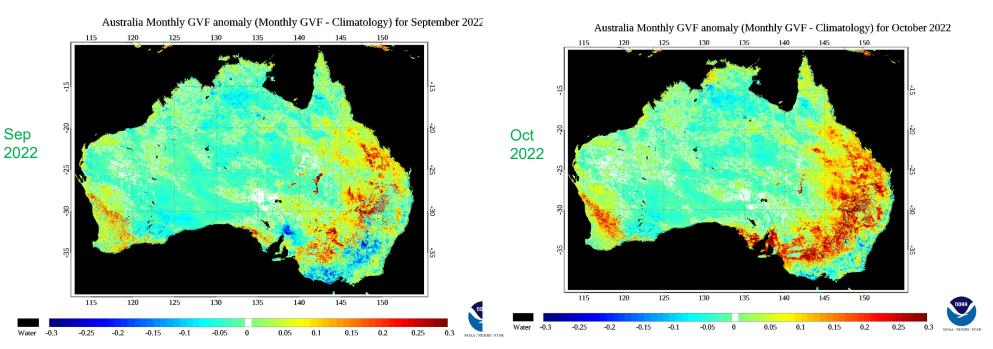


- VIIRS GVF in October 2022 is higher than average year in the east of Australia
- The Vegetation health index map also showed the favorable vegetation condition in Oct 2022 in the east of Australia

NOAA JPSS Program Office Monthly • OFFICIAL USE ONLY

JPSS

# More vegetation in eastern Australia in Oct 2022



- The area of positive vegetation anomaly increased significantly in the east of Australia from September 2022 to October 2022
- A La Niña event has been declared for the third year in a row. Eastern and northern Australia are wetter than in normal years.
- The 3-year La Niña series resulted in lush grasslands (more green vegetation)

https://theconversation.com/lush-grasslands-higher-allergy-risks-what-hay-fever-sufferers-can-expectfrom-another-la-nina-season-189982?utm\_source=linkedin&utm\_medium=bylinelinkedinbutton NOAA JPSS Program Office Monthly • OFFICIAL USE ONLY



# Leaf Area Index

#### November 2022

#### Accomplishments / Events:

- Expand BELMANIP2 sites to 3\*3 km area, and got more training data, apply the strict criteria to screen the suspicious data. The new dataset shows good performance compared with previous dataset, and also consistent results in k-fold cross validation.
- Define the convex hull for each biome type, to exclude the training dataset far • from the cluster, and thereafter use the defined polygon to mark the input data in the hull or not.
- Improve the time series smoothing and gap filling method for real time LAI • generation, use the adaptive SG to create the LAI envelop and iterate to remove the outliers.
- Prepared the LAI test data for the model test.

Milestones	Original Date	Forecast Date	Actual Completion Date	Variance Explanation
Quality Monitoring Concept and Long-term Maintenance Concept defined	Oct-22	Oct-22	Oct-22	
Experimental dataset produced for model test	Oct-22	Nov-22		
Development processing system and Initial Information Technology (IT) Security concept defined	Nov-22	Dec-22		
Critical Design Review (CDR)	Feb-23	Feb-23		
Code is prepared for implementation	Apr-23	Apr-23		
CCAP Initial Delivery	Jul-23	Aug-23		

#### **Overall Status:**

	Green <sup>1</sup> (Completed)	Blue <sup>2</sup> (On-Schedule)	Yellow <sup>3</sup> (Caution)	Red <sup>4</sup> (Critical)	Reason for Deviation
Cost / Budget		х			
Technical / Programmatic		х			
Schedule		Х			

Project has completed. 1.

2. Project is within budget, scope and on schedule.

З. Project has deviated slightly from the plan but should recover.

Red SR

Project has fallen significantly behind schedule, and/or significantly over budget. 4.

#### Issues/Risks:

None

Highlights:

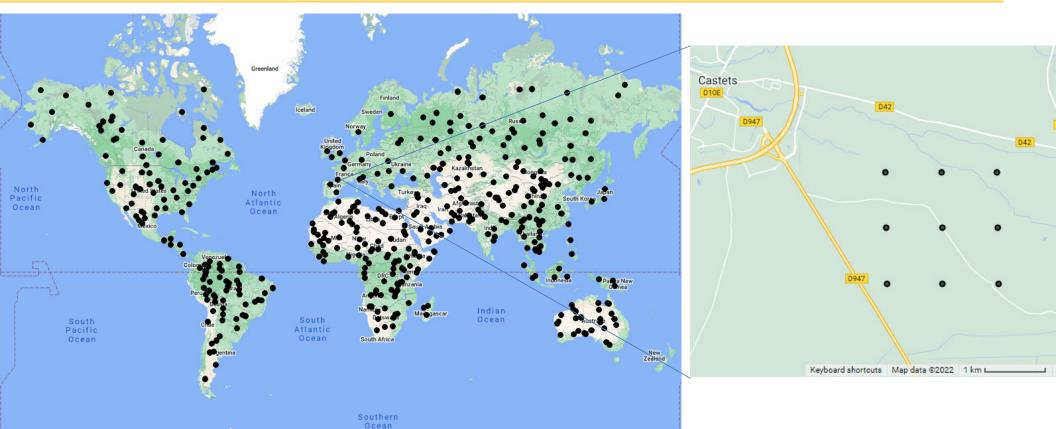
#### 0.6 2500 0.5 Expand the training dataset from single 2000 0.4 BELMANIP2 sites to 3\*3 NIR SR 0.3 1500 km area, and use the convex hull the refine the 1000 02 input data (via Red and NIR space) 500 0.1 0.14 0.02 0.04 0.06 0.08 0.1 0.12 0

NOAA JPSS Program Office Monthly • OFFICIAL USE ONLY



## Expand training data set at the BELMANIP2 3\*3 km

November 2022



Since the BELMANIP2 445 sites data is not enough for some biome types (e.g. evergreen broadleaf forest), expand the data from single point to 3\*3 km data. So 4005 sites in 9 years (2013-2021) Total matchup > 450,000



# New Dataset performance compared with the precious data

EBF performance using the new dataset.

Statistics Items	Value
Training RMSE	0.2278
Training R2	0.932
Validation RMSE	0.3157
Validation R2	0.8797

Overall performance using the new dataset.

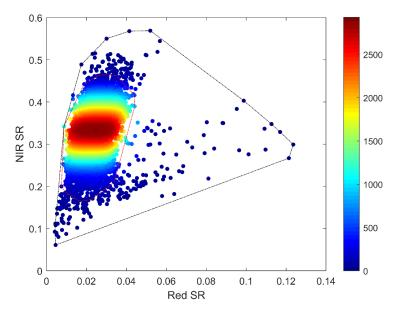
Statistics Items	Value
Training RMSE	0.1319
Training R2	0.9908
Validation RMSE	0.1729
Validation R2	0.9842

EBF performance using the previous dataset.

Statistics Items	Value
Training RMSE	0.3478
Training R2	0.8667
Validation RMSE	0.4142
Validation R2	0.7899

Overall performance using the previous dataset.

Statistics Items	Value
Training RMSE	0.1864
Training R2	0.9817
Validation RMSE	0.2495
Validation R2	0.9679



The convex hull of the input Red/NIR data (Evergreen Broadleaf Forest), the black polygon is the original one, while the red is the refine one, which will be use for QC

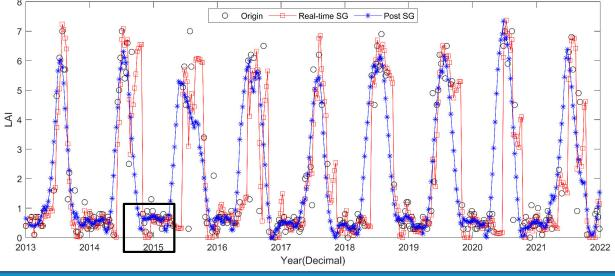


## LAI Time Series Smoothing and Gap Filling

November 2022

Pixels failed in cloud mask or heavy aerosol detection.

- Training dataset screening (both SR and LAI)
- LAI product post processing (gap filling & smoothing).
- For LAI, adaptive S-G filter is used (2 iteration to improve the filter)
  - > First SG, calculate the weight, the far below the envelop, the smaller weight assigned.
  - > Second SG, filtering using the weighted data
- For SR, BRDF has big impact on time series, smoothing method is not as good as vegetation.
  - Add blue band threshold according the prior knowledge. |R\_Blue R\_Blue0| < K(D D0| + L</p>



NOAA JPSS Program Office Monthly • OFFICIAL USE ONLY



# **Vegetation Health**

November 2022

#### Accomplishments / Events:

- Preparing to add NOAA-21 vegetation health products to the suite of JPSS vegetation health product
- Vegetation Health product and GVF products are in use for synergistic applications and anomaly resolutions.

#### Overall Status:

	Green <sup>1</sup> (Completed)	Blue <sup>2</sup> (On-Schedule)	Yellow <sup>3</sup> (Caution)	Red <sup>4</sup> (Critical)	Reason for Deviation
Cost / Budget		х			
Technical / Programmatic		х			
Schedule		х			

1. Project has completed.

2. Project is within budget, scope and on schedule.

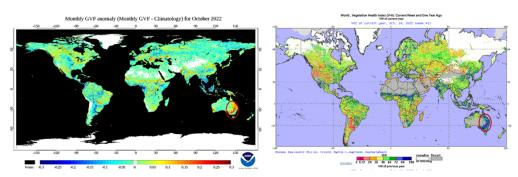
3. Project has deviated slightly from the plan but should recover.

Project has fallen significantly behind schedule, and/or significantly over budget.

#### <u>Issues/Risks:</u>

None

#### Synergistic use of Vegetation Health and GVF products



- VIIRS GVF in October 2022 is higher than average year in the east of Australia
- The Vegetation health index map also showed the favorable vegetation condition in Oct 2022 in the east of Australia

Milestones	Original Date	Forecast Date	Actual Completion Date	Variance Explanation
NOAA-21 Vegetation Health Beta Maturity	Jul-23	Jul-23		

#### 55



# **Ocean Color**

November 2022

#### Accomplishments / Events:

- Collaborative work with CCNY on, (1) the comparison of concurrent LISCO reflectance measurements with NOAA CoastWatch satellite data products (VIIRS-SNPP, VIIRS-NOAA 20, OLCI-S3A & OLCI-S3B)
- Collaborative work with CCNY on the estimation of slope variances from polarimetric measurements

#### Overall Status:

	Green <sup>1</sup> (Completed)	Blue <sup>2</sup> (On-Schedule)	Yellow <sup>3</sup> (Caution)	Red <sup>4</sup> (Critical)	Reason for Deviation
Cost / Budget		х			
Technical / Programmatic		х			
Schedule		х			

1. Project has completed.

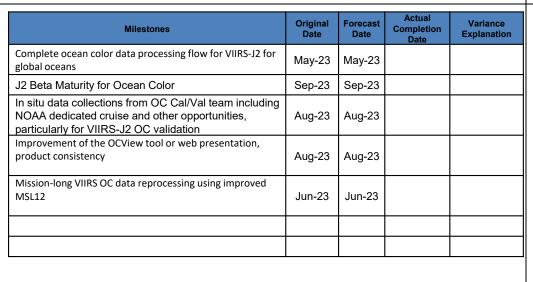
2. Project is within budget, scope and on schedule.

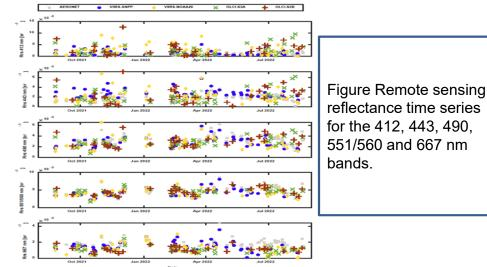
3. Project has deviated slightly from the plan but should recover.

Project has fallen significantly behind schedule, and/or significantly over budget.

#### Issues/Risks:

Reviewing NDE Migration/J2 Beta Deliveries to NCCF to minimize delays for end users to access J2 data as early as possible without compromising quality







# Sea Surface Temperature

November 2022

#### Accomplishments / Events:

Milestones

NOAA-21 SST product Beta Maturity

GAC/FRAC & MODIS).

NOAA-21 SST product Provisional Maturity

Product consistency and validation activities w/NPP/N20, non-JPSS LEO SSTs (AVHRR

• Reviewed FY23 budget allocation for JSTAR SST. Propose reallocating some contracts funding to hardware refresh due to age of IT systems, large data volumes and FY22 IT procurement shortfall. Will provide more information in December for JSTAR consideration.

Original

Date

Mar-23

Jun-23

Sep-23

Forecast

Date

Mar-23

Jun-23

Sep-23

• Preparing for NOAA-21 SST products and upcoming maturity reviews.

#### **Overall Status:**

	Green <sup>1</sup> (Completed)	Blue <sup>2</sup> (On-Schedule)	Yellow <sup>3</sup> (Caution)	Red <sup>4</sup> (Critical)	Reason for Deviation
Cost / Budget		х			
Technical / Programmatic		х			
Schedule		х			


1. Project has completed.

- 2. Project is within budget, scope and on schedule.
- 3. Project has deviated slightly from the plan but should recover.
- 4. Project has fallen significantly behind schedule, and/or significantly over budget.

#### <u>lssues/Risks:</u>

Tonga volcanic eruption may result in cold SST biases of unknown magnitude.

#### Highlights: SST product from JSTAR Mapper, showing the Gulf Stream



Actual

Completion

Date

Variance

Explanation



# **VIIRS Polar Winds**

#### Accomplishments / Events:

- VIIRS Tandem Winds Show Superior Quality over Single JPSS Winds: The experimental VIIRS Tandem Winds product that uses the Enterprise framework for a triplet of M15 (IR, 11 µm) overpasses from the combination of NPP and NOAA-20 VIIRS has been running at CIMSS since April 2021. Validation of the three-satellite tandem winds with rawinsonde data winds (either NPP-N20-NPP or N20-NPP-N20) shows improved error statistics over the single-satellite winds (N20 or NPP) winds. Similar studies with two-orbit tandem winds are in progress.
- Resolution of a VIIRS Polar Winds Remapping Issue: The winds science team worked with the Algorithm Scientific Software Integration and System Transition Team (ASSISTT) to verify a software update that corrected an issue with the remapping of data used as input by the winds algorithm. The quality and coverage of the VIIRS wind product data generated with this fix were subsequently verified. ASSISTT delivered the software fix to NDE for operational implementation.

Milestones	Original Date	Forecast Date	Actual Completion Date	Variance Explanation
Transition VIIRS tandem "doublet" winds from heritage to Enterprise algorithm in FW2.x	Apr-23	Apr-23		
Evaluate the impact of VIIRS tandem winds on NWP forecasts	Jun-23	Jun-23	Partially complete	
Generate VIIRS SWIR, DNB, "doublet" tandem winds over a 1-2 month period for use in forecast impact experiments by NWP Centers	Jul-23	Jul-23		
Evaluation of VIIRS DNB winds and impact to NWP	Sep-23	Sep-23		
NOAA-21 VIIRS Polar Winds Beta Maturity	Sep-23	Sep-23		

#### **Overall Status:**

	Green <sup>1</sup> (Completed)	Blue <sup>2</sup> (On-Schedule)	Yellow <sup>3</sup> (Caution)	Red <sup>4</sup> (Critical)	Reason for Deviation
Cost / Budget		х			
Technical / Programmatic		х			
Schedule		х			

1. Project has completed.

2. Project is within budget, scope and on schedule.

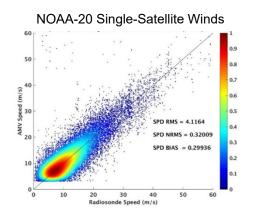
3. Project has deviated slightly from the plan but should recover.

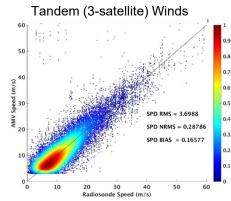
4. Project has fallen significantly behind schedule, and/or significantly over budget.

#### Issues/Risks:

None

## <u>Highlight: Single and Tandem VIIRS Winds</u> Compared to Rawinsondes





# Accomplishments / Events

# **NUCAPS** Products

November 2022

- NUCAPS team successfully completed the DAP delivery to the ASSISTT team, and testing of various new updates incorporated into the DAP. Updates going into the new DAP include, (1) Averaging Kernels for both JPSS and MetOp-B/C, (2) Temperature Damping factor update for JPSS (NOAA-20) to improve lower troposphere temperature bias, (3) New ozone climatology to improve O3 retrievals, (4) CO2 first guess updates, and (5) Surface corrections.
- NUCAPS team revisited NOAA-21 ready NUCAPS product generation in preparation for the upcoming first light NOAA-21 first light CrIS data. Revisited and tested the IR and microwave tuning, and first guess cloudy and clear regression methodologies in preparation for the NOAA-21 updates, and continuation of Validation Archive (VALAR) data sets.
- Completed a study and analysis of three severe thunderstorm (downburst) wind events over southern England and Wales that occurred between 23 October and 2 November 2022. Overall, as shown in the figure, the early afternoon (1222 UTC) NOAA-20 NUCAPS soundings qualitatively indicate the strongest signal for severe thunderstorm and downburst occurrence.
- Prepared initial draft presentations for a set of four NUCAPS abstracts for a presentation at the upcoming AMS-2023 conference.
- One of the NUCAPS team members, Nick Nalli participated as the as the lead AEROSE scientist on the 2022 NOAA PNE/AEROSE cal/val campaign, NOAA Ship Ronald H. Brown, Atlantic Ocean, 1 November to 9 December 2022. Dedicated radiosondes were launched for NOAA-20 and Metop-B,-C overpasses for validation of NUCAPS and other validation experiments.

Milestones	Original Date	Forecast Date	Actual Completion Date	Variance Explanation		
DAP Delivery with updates related damping factor, surface corrections, MetOp-B/C Averaging Kernels	Oct-22	Oct-222	11/04/22			
NOAA-21 Ready NUCAPS product evaluations with the upcoming CrIS first light data and ATMS TDRs, and user support for the CrIS Beta Maturity Review	Jan-23	Jan-23		Awaiting for the NOAA-20 CrIS first light data		
Implementing Validation Archive (VALAR) and focus- day data collections for NOAA-21 NUCAPS product validations	May-23	May-23				
NOAA-21 NUCAPS Product Beta Maturity	May-23	May-23				
NOAA-21 NUCAPS T(p), q(p), O3(p) Provisional Maturity	Nov-23	Nov-23				
NOAA JPSS Program Office Month						

#### **Overall Status:**

	Green <sup>1</sup> (Completed)	Blue <sup>2</sup> (On-Schedule)	Yellow <sup>3</sup> (Caution)	Red <sup>4</sup> (Critical)	Reason for Deviation
Cost / Budget		х			
Technical / Programmatic		х			
Schedule		Х			

1. Project has completed.

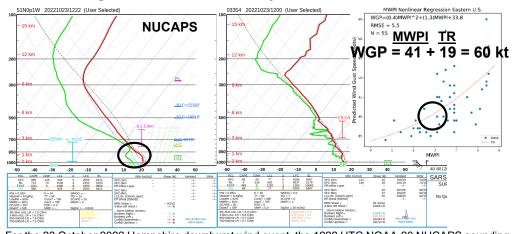
2. Project is within budget, scope and on schedule.

3. Project has deviated slightly from the plan but should recover.

4. Project has fallen significantly behind schedule, and/or significantly over budget.

#### Issues/Risks:

None



For the 23 October 2022 Hampshire downburst wind event, the 1222 UTC NOAA-20 NUCAPS sounding indicated a strong signal for downburst occurrence with gust potential of 60 kt. A downburst wind gust of 54 kt was recorded at Middle Wallop Airport, Hampshire (55 miles SW of London) at 1515 UTC.

NOAA JPSS Program Office Monthly • OFFICIAL USE ONLY

#### England Downbursts Study Part 1: 23 October 2022



# **MiRS Products**

November 2022

#### Accomplishments / Events:

Following the successful JPSS-2 launch on November 10th, ATMS data became available on November 21<sup>st</sup>. The MiRS science team began immediately processing the data with good results and produced a first light image of global retrieved TPW approximately one day later. Daily processing is continuing and the cal/val activities have begun. The highlighted images show the performance of both MiRS NOAA-21 (JPSS-2) and NOAA-20 ATMS retrieved TPW on November 24<sup>th</sup>, when the orbits of both satellites were nearly collocated, allowing for a unique opportunity to intercompare performance. Results show that the NOAA-21 retrieval performance is almost identical to that of NOAA-20, indicating that the input SDR data quality is high, and the retrieval is already processing the data correctly with no tuning.

Milestones	Original Date	Forecast Date	Actual Completion Date	Variance Explanation
NOAA-21 MiRS products from J2-Ready MiRS algorithm in support of ATMS TDR/SDR Beta Maturity	Nov-22	Nov-22	Nov-22	
NOAA-21 MiRS products from J2-Ready MiRS algorithm in support of ATMS TDR/SDR Provisional Maturity	Dec-22	Dec-22	Dec-22	
NOAA-21 MiRS product validations, Beta Maturity	Mar-23	Mar-23		
MiRS DAP (v11.9): integrate SFR algorithm updates, code/science improvements, final J2 launch delivery	Jul-23	Jul-23		
NOAA-21 MiRS product validations, Provisional Maturity	Aug-23	Aug-23		

#### **Overall Status:**

	Green <sup>1</sup> (Completed)	Blue <sup>2</sup> (On-Schedule)	Yellow <sup>3</sup> (Caution)	Red <sup>4</sup> (Critical)	Reason for Deviation
Cost / Budget		х			
Technical / Programmatic		х			
Schedule		Х			

1. Project has completed.

2. Project is within budget, scope and on schedule.

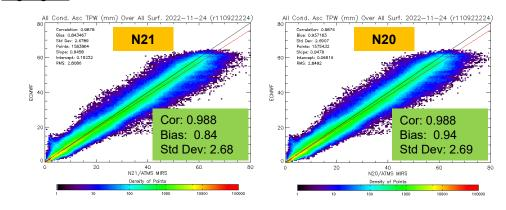
3. Project has deviated slightly from the plan but should recover.

4. Project has fallen significantly behind schedule, and/or significantly over budget.

#### Issues/Risks:

None

#### Highlights:



Intercomparison of MiRS NOAA-21 and NOAA-20 ATMS TPW retrieval performance relative to ECMWF analysis on 2022-11-24. Statistics show nearly identical performance.



# **Snowfall Rate**

#### Accomplishments / Events:

- A standalone Enterprise SFR system has been developed and delivered to ASSISTT. The system includes NOAA-21 (pre-launch algorithm), NOAA-20, S-NPP, NOAA-19, Metop-C and Metop-B. The SFR team worked with ASSISTT to ensure the package meets the NCCF standards.
- Generated first light NOAA-21 SFR images and submitted to the JPSS program and JSTAR.
- Completed building a new SFR website (<u>http://sfr.umd.edu</u>). The page is user friendly and has a range of functionalities to facilitate its use. The SFR product from five satellites is produced at the Cooperative Institute for Satellite Earth System Science (CISESS) in near real-time using direct broadcast data from University of Wisconsin. Product images are overlaid on Google Maps on the new website. Besides SFR, the website also features an experimental radar-satellite merged snowfall rate product, mSFR.

#### Overall Status:

	Green <sup>1</sup> (Completed)	Blue <sup>2</sup> (On-Schedule)	Yellow <sup>3</sup> (Caution)	Red <sup>4</sup> (Critical)	Reason for Deviation
Cost / Budget		х			
Technical / Programmatic		х			
Schedule		х			

1. Project has completed.

2. Project is within budget, scope and on schedule.

3. Project has deviated slightly from the plan but should recover.

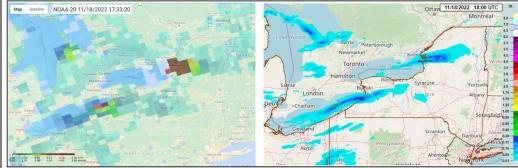
4. Project has fallen significantly behind schedule, and/or significantly over budget.

#### <u>lssues/Risks:</u>

None

#### Highlights: SFR Captures Intense Lake Effect Snow

Milestones	Original Date	Forecast Date	Actual Completion Date	Variance Explanation
Train a new machine learning snowfall detection model using N21 observations	Apr-23	Apr-23		
Train new machine learning models for 1DVAR initialization and SFR bias correction using N21 observations	Apr-23	Apr-23		
NOAA-21 SFR beta maturity review	May-23	May-23		
Enterprise SFR science code delivery to ASSISTT including N21 beta maturity SFR	May-23	May-23		
Enhance orographic snowfall retrieval through machine learning	Sep-23	Sep-23		



Lake effect snow on November 18, 2022. Left: NOAA-20 SFR at 17:33 UTC; right: gauge-corrected Multi-Radar Multi-Sensor (MRMS) precipitation analysis at 18 UTC.



# OMPS Ozone (V8Pro, V2Limb & V8TOz)

November 2022

#### Accomplishments / Events:

- R. Lindsay delivered the new V2Limb Level 1a, 1b and 1g codes / examples to ASSISTT.
- J. Niu confirmed the performance of the ASSISTT implementation of the V8TOz algorithms to generate MetOp-A & -B GOME-2 products in the Cloud in pipeline processing mode.
- L. Flynn participated in planning meetings to prepare to host the GSICS Annual Research and Data Working Group meeting at NCWCP in March 2023.
- Team members are confirming that the codes to read, analyze, plot, monitor and create overpass matchups are ready for the NOAA-21 OMPS records.
- Z. Zhang and J. Niu are revising two submitted journal articles in response to reviewers.
- J. Niu and J Wild prepared two AGU Posters.
- J. Wild participated in the eGMAC meeting.
- E. Beach worked with IT to move the ozone product monitoring pages to an internal location.
- L. Flynn participated in the GEMS Workshop in Seoul Korea.

Overall	Status:

	Green <sup>1</sup> (Completed)	Blue <sup>2</sup> (On-Schedule)	Yellow <sup>3</sup> (Caution)	Red <sup>4</sup> (Critical)	Reason for Deviation
Cost / Budget		х			
Technical / Programmatic		х			
Schedule		х			

1. Project has completed. 2. Project is within budget, scope and on schedule.

3. Project has deviated slightly from the plan but should recover.

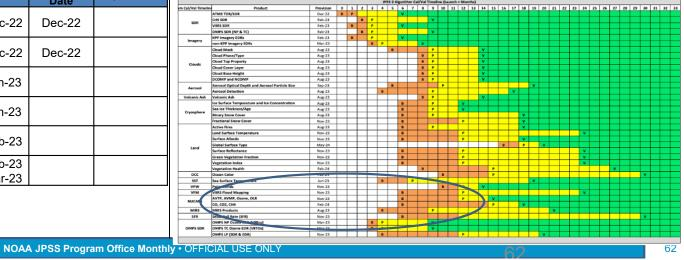
4. Project has fallen significantly behind schedule, and/or significantly over budget.

#### Issues/Risks: None

# Highlights: Key dates for J2 Ozone Provisional Status are March 2023 for NP and TC, November 2023 for LP

Actual Original Variance Forecast **Milestones** Completion Explanation Date Date Date Verify performance of V8TOz for MetOp-B & -Dec-22 Dec-22 Dec-22 C for GOME-2 Provide new Level 1a, 1b and 1g for S-NPP Dec-22 Dec-22 Dec-22 **OMPS V2Limb** Provide Delta to Level 1a, 1b and 1g for Jan-23 Jan-23 NOAA-21 OMPS V2Limb Document Beta Maturity for V8TOz and V8Pro Jan-23 Jan-23 NOAA21 OMPS Ozone V8Pro, V8TOz Beta Feb-23 Feb-23 Maturity Update V8TOz and V8Pro tables for NOAA-21 Feb-23 Feb-23 Provisional Mar-23 Mar-23

J2 Maturity Timeline 09/02/2022





# **GCOM-W**

#### Accomplishments / Events:

- AMSR3 Science Team Meeting: Walt Meier of the National Snow and Ice Data Center and a member of the Cryosphere Team, attended the JAXA GCOM-W/AMSR3 Science Team meeting in Tokyo 7-10 November 2022. Dr. Meier gave a presentation on AMSR2 activities with a focus on NOAA's sea ice products.
- Arctic basin-wide sea ice thickness retrieval paper published: A paper titled "A simple model for daily basin-wide thermodynamic sea ice thickness growth retrieval" by James Anheuser (CIMSS), Yinghui Liu (STAR), and Jeff Key (STAR), has been published in The Cryosphere. The focus of this paper is to develop a retrieval method for estimating thermodynamic sea ice thickness growth from space by linking a thermodynamic sea ice energy balance relation and retrieved snow-ice interface temperature from passive microwave satellite data. The paper is available at https://tc.copernicus.org/articles/16/4403/2022/.
- Reviewing options/schedule for GCOM-W AMSR2 and GOSAT-GW AMSR3 Continuity given funding concerns. GOSAT-GW to launch in Spring 2023 (TBC).

Milestones	Original Date	Forecast Date	Actual Completion Date	Variance Explanation
Assessment of all EDR's for AMSR2, initiate changes for AMSR3	Sep-23	Sep-23		
Continue AMSR2 L1 monitoring; develop AMSR3 capabilities	Sep-23	Sep-23		
Deliver algorithm updates, as appropriate	May-23	May-23		

#### **Overall Status:**

	Green <sup>1</sup> (Completed)	Blue <sup>2</sup> (On-Schedule)	Yellow <sup>3</sup> (Caution)	Red <sup>4</sup> (Critical)	Reason for Deviation
Cost / Budget		х			
Technical / Programmatic		х			
Schedule		Х			

1. Project has completed.

2. Project is within budget, scope and on schedule.

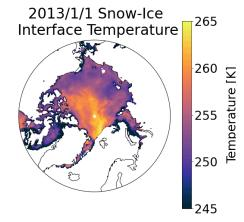
3. Project has deviated slightly from the plan but should recover.

4. Project has fallen significantly behind schedule, and/or significantly over budget.

#### <u>Issues/Risks:</u>

Need additional funding for continuity of GCOM-W AMSR2 and GOSAT-GW AMSR3 products

#### Highlights: Arctic snow-sea ice interface temperature from AMSR2



Snow–ice interface temperatures on 1 January 2013 derived from AMSR2 radiances, used in estimating sea



### **JSTAR Mapper and NPROVS**

November 2022

#### Accomplishments / Events:

- JSTAR Mapper Quarterly Meeting held, staff successfully setup password protected version of site to display NOAA-21 data before it becomes provisional and started creating image tiles for the first set of NOAA-21 products, for example, VIIRS, proof that the image generation system is now capable of ingesting and processing NOAA-21 data.
- NPROVS team member Dr Bomin Sun attended the 14<sup>th</sup> Global Climate Observing System (GCOS) Reference Upper Air Network (GRUAN) Implementation and Coordination Meeting (ICM-14) held in LaReunion Island; A. Reale attended virtually (**Highlight**)
- Work continues to reprocess the NPROVS Special datasets from the GCOS Reference Upper Air network (GRUAN) including a detailed first light dataset which confirmed overall scientific integrity.
- · Preliminary results were generated for the NUCAPS v3.1 processing system and are under review

Milestones	Original Date	Forecast Date	Actual Completion Date	Variance Explanation
JSTAR Mapper: Maintain / expand operational JSTAR Mapper Site	Sep-23	Sep-23		
NPROVS: Maintain /expand NPROVS Sounding Product/Sensor Monitoring/Assessment	Sep-23	Sep-23		
JPSS Dedicated Radiosonde Programs: Maintain programs for polar satellite synchronized radiosondes, expand to NOAA-21	Sep-23	Sep-23		
User Support:: Coordinate with JPSS User (NUCAPS) and Hydrological (MiRS) Initiatives	Sep-23	Sep-23		

#### **Overall Status:**

	Green <sup>1</sup> (Completed)	Blue <sup>2</sup> (On-Schedule)	Yellow <sup>3</sup> (Caution)	Red <sup>4</sup> (Critical)	Reason for Deviation
Cost / Budget		х			
Technical / Programmatic		х			
Schedule		х			

1. Project has completed.

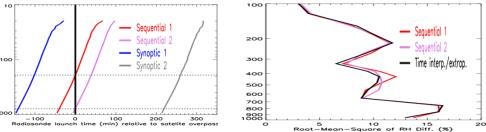
2. Project is within budget, scope and on schedule.

3. Project has deviated slightly from the plan but should recover.

4. Project has fallen significantly behind schedule, and/or significantly over budget.

#### Issues/Risks: None

#### Highlights: Presentation by Dr Sun at GRUAN ICM-14



The above panels presented by Dr Sun at GRUAN ICM-14 summarize the potential benefits of launching sequential radiosondes synchronized with satellite overpass as part of the JPSS dedicated radiosonde program. The left panel shows vertical temporal (minutes) differences of 4 sondes, the two outer plots are the routine synoptic and the two inner plots are sequential radiosondes launched 30 minutes apart; the black line is the time of satellite overpass. The right side plots are RMS differences for relative Humidity (RH) between NUCAPS soundings minus radiosonde (Black) from the sequential radiosonde; sample size is 60. As can be seen the RMS differences for the time interpolated radiosonde is overall reduced signaling potential benefits from interpolating sequential radiosondes in overall satellite product (and sensor) cal/val. Such benefits are considered valuable in the context of climate application and important to promote the continuation of sequential radiosondes launches in JPSS dedicated radiosonde programs.